

# Kogarah Council Planning Proposal

Prepared by Kogarah Council August 2014

# TABLE OF CONTENTS

BAC	GRO	JND		I
PART	1	OBJECTIVE	OR INTENDED OUTCOMES	2
PART	2	EXPLANAT	ION OF PROVISIONS	5
2.1	Amen	lments to Writ	en Instrument – Kogarah LEP 2012	5
2.2	Amen	lments to Land	Use Zones – Kogarah LEP 2012	15
	2.2.I	Deletion of the	e Zone E4 – Environmental Living Zone	15
	2.2.2	Deletion of the	e Zone RE2 – Private Recreation Zone	16
	2.2.3	Introduction o	f the Zone R4 – High Density Residential Zone	16
	2.2.4	Introduction o	f the Zone B6 – Enterprise Corridor	19
	2.2.5	Introduction o	f the Zone E2 – Environmental Conservation	22
2.3	Amen	lments to Land	Use Tables – Kogarah LEP 2012	23
2.4	Amen	Iments to Part 4	4 – Principal Development Standards	25
	2.4.1	Minimum subd	ivision lot size	25
	2.4.2	Floor space rat	tio (FSR)	26
2.5	Amen	lments to Schee	lule I – Additional Permitted Uses	27
	2.5.I	Amendments t	o Schedule I, Clauses I-15	28
	2.5.2	Amendments t	o Schedule I, Clause 16	30
	2.5.3	Deletion of Cla	ause 17 in Schedule 1	33
	2.5.4	Amendment to	Schedule I, Clause 18	34
	2.5.5	Amendment to	Schedule I, Clause 19	36
	2.5.6	Deletion of Cla	ause 20, Schedule 1	39
2.6	Amen	lments to Schee	lule 2 – Exempt Development	40
2.7	Amen	lment to Sched	ule 5 – Environmental Heritage	41
2.8	Amen	lments to Koga	rah LEP 2012 Map Series	41
	2.8.1	Amendments t	o existing maps	41
	2.8.2	Introduction o	f new maps	42
2.9	Releas	e of Population	and Dwelling Projections for NSW	42
	2.9.1	Population Pro	jections – Kogarah	43
	2.9.2	Dwelling Proje	ctions – Kogarah	43
2.10	Impler	nenting the Kog	arah 2031 Housing Strategy	43
	2.10.1	Proposed Rezo	onings – Kogarah 2031 Housing Strategy	45
	2.10.2	Review of FSR	and Heights in Commercial Centres	61
		Kogarah 2031	Housing Strategy	
		2.10.2.1	Review of the B4 – Mixed Use Zone	61

C- 1

		2.10.2.	Review of the BI – Neighbo Local Centres Zone	ourhood Centre Zone and B2 –	
					62
	2.10.3		of FSR and Heights in the R3 – Me 2031 Housing Strategy		
	2104	<b>р</b> . н			66
	2.10.4	Providi	g increased opportunities for dual	• •	70
	2.10.5	Introdu	ction of Local Provisions relating to	0	71
2.11	SP2 – I	nfrastru	ture Zone Review		73
2.12	Review	of Op	n Space Lands		75
	2.12.1	Land P	oposed to be zoned REI – Public F	Recreation	75
	2.12.2	Land P	oposed to be rezoned from REI –	Public Recreation	79
		(a)	Elizabeth Street Reserve, Allawah		79
		(b)	A Stuart Street, Blakehurst	:	80
		(c)	52 Waratah Street, Blakehurst	:	81
		(d)	21A Queens Road, Connells Point	:	81
		(e)	Nos 4 & 10 Water Street, Sans So	uci	83
		(f)	No 8A Wyong Street, Oatley	:	86
	2.12.3		oposed to be rezoned from RE2 – cre Road, South Hurstville		87
	2.12.4	Strateg	c Open Space Link from Denman S		/e 88
2.13	Classifi	cation o	Land	•	90
PART	3	JUSTI	ICATIONS		93
3.1	Need f	or the l	anning Proposal		93
	3.1.1	Kogara	2031 Housing Strategy		93
	3.1.2	Kogara	Employment Lands and Economic	Development Strategy	93
	3.1.3	Open S	bace Review		98
3.2	Relatio	onship to	Strategic Planning Framework		99
3.3	Enviro	nmental	Social and Economic Impact		103
3.4	State a	nd Con	nonwealth Interests		104
PART	4	MAPF	NG		105
PART	5	СОМ	IUNITY CONSULTATION		105
PART	6	PROJ	CT TIMELINE		107

# List of Appendices

Appendix I	Draft Land Use Tables
Appendix 2	Review of Schedule I – Additional Permitted Uses
Appendix 3	Amendments to Schedule 2 – Exempt Development
Appendix 4	Draft Kogarah LEP 2012 Clauses
Appendix 5	Reclassification of Council owned land
Appendix 6	Minimum Lot Size for Dual Occupancy Map
Appendix 7	SP2 – Infrastructure Zonings
Appendix 8	Assessment of Consistency with SEPPs
Appendix 9	Review of Section 117 Ministerial Directions

# Attached Under Separate Cover

- Kogarah 2031 Housing Strategy
  Open Space Review 2014
  Kogarah Economic and Employment Lands Strategy

# List of Tables

Table I	Overview of Amendments to Kogarah LEP 2012 – Written Instrument
Table 2	Review of existing Land Use Tables (Kogarah LEP 2012)
Table 3	Review of Schedule 1, Clause 1-15
Table 4	Review of Schedule 1, Clause 16
Table 5	Review of Schedule 1, Clause 17
Table 6	Review of Schedule 1, Clause 18
Table 7	Review of Schedule 1, Clause 19
Table 8	Amendments to existing Kogarah LEP Map Series
Table 9	New Maps
Table 10	Population Projections - Kogarah (NSW State Government 2014)
Table II	Dwelling Projections - Kogarah (NSW State Government 2014)
Table 12	Proposed Rezonings: Kogarah 2031 Housing Strategy
Table 13	Height and FSR in the B4 – Mixed Use Zones
Table 14	Height and FSR in the BI and B2 Zones
Table 15	Review of FSR and Height in the R3 – Medium Density Residential Zone: Kogarah 2031 Housing Strategy
Table 16	SP2 – Infrastructure Zonings
Table 17	Land Proposed to be zoned REI
Table 18	Reclassification of Land from Community to Operational

#### BACKGROUND

Kogarah Local Environmental Plan 2012 (KLEP 2012) represented a conversion of the Kogarah LEP 1998 to the Department of Planning's Standard Instrument LEP and was gazetted in January 2013. That Plan was not a review of the statutory planning controls as it was a conversion of the existing plan to the new Standard Instrument LEP format. At the time of preparing Kogarah LEP 2012 there was no strategic review of zonings and development standards (height, floor space ratio, minimum allotment sizes etc.) and no strategic review of policy relating to employment lands or housing was undertaken.

The Community Strategic Plan, Bright Future, Better Lifestyle 2030 identified the need to provide diverse, sustainable, adaptable and affordable housing options throughout the Kogarah Local Government Area (LGA). Issues such as housing choice, availability and access to public transport and services were all identified as key factors in facilitating positive housing outcomes for current and future residents of the Kogarah LGA. The Community Strategic Plan recognises that housing is not just about a physical roof over heads - it is about lifestyle, wellbeing and creating and maintaining the better lifestyle that our residents value in the City of Kogarah.

Council has now completed the relevant background studies to undertake a strategic review of Kogarah LEP 2012. This Planning Proposal aims to implement the recommendations of the recent studies and Council strategies that have been undertaken, which include the following:

- Kogarah 2031 Housing Strategy
- Kogarah Employment Lands and Economic Development Strategy
- Open Space Review

Council resolved at its meeting on the 28 July 2014 to prepare a Planning Proposal which amends Kogarah Local Environmental Plan (LEP) 2012. The proposed amendments have been prepared as options for additional housing opportunities across the City to meet the future needs of our community. The Planning Proposal proposes to amend zonings and land use tables, introduce height and floor space ratio controls (principal development standards) and review and amend the associated maps.

This Planning Proposal contains an explanation of the intended effect and justification for a proposed amendment to the Kogarah Local Environmental Plan 2012. The Planning Proposal has been prepared in accordance with section 55 of the Environmental Planning and Assessment Act 1979 (EP&A Act) and the relevant Department of Planning Guidelines including A Guide to Preparing Local Environmental Plans and A Guide to Preparing Planning Proposals.

The Planning Proposal applies to the whole Kogarah LGA.

# PART I OBJECTIVE OR INTENDED OUTCOMES

This section of the Planning Proposal sets out the objectives or intended outcomes of the Planning Proposal.

The main objectives of the Planning Proposal are to amend Kogarah LEP 2012 to:

- (a) Provide opportunities for the future redevelopment of specific land for dual occupancy development, multi-unit residential development and shop-top housing which:
  - $\circ$  is in close proximity to transport nodes and commercial centres;
  - encourages the use of public transport;
  - $\circ$  provides for diversity and choice in housing across the LGA; and
  - is adequate to assist achieve Council's dwelling target under the State Government's Metropolitan Strategy and draft South Subregional Strategy
- (b) Include the following specific actions with regard to increasing housing choice:
  - (i) Rezoning land in and around centres to increase residential development capacity.
  - (ii) Introduce the R4 High Density Residential zone and associated land use tables in areas close to the Kogarah and Hurstville Town Centres to allow increased residential development.
  - (iii) Provide increased development potential (height and floor space ratio) in areas to encourage a range of residential development.
  - (iv) Introduce principal development standards (height of buildings and floor space ratio) for land across the LGA.
  - (v) Provide greater flexibility for dual occupancy development in the R2 Low Density zone.
  - (vi) Provide greater flexibility for the subdivision of land in the R2 Low Density zone.
  - (vii)Delete the E4 Environmental Living zone and associated land use tables.

(viii)Introduce a local provision to permit seniors housing in the form of self contained dwellings on large sites in the R2 – Low Density zone.

- (c) Achieve the outcomes of the Kogarah Employment Lands and Economic Development Strategy through the review of height and floor space ratio requirements for existing commercial zones and the introduction of a B6 – Enterprise Corridor zone and associated land use table for sites along the Princes Highway.
- (d) Amend Schedule I Additional Permitted Uses of Kogarah LEP 2012 by rationalising properties identified within the Schedule.
- (e) Amend Schedule 2 Exempt Development to align Kogarah LEP 2012 with recent amendments to State Environmental Planning Policy (Exempt and Complying Development Codes) 2008 (Codes SEPP).

- (f) Amend Schedule 5 Environmental Heritage to delete Item No II17, being the Mortdale Railway Station and car sheds, Illawarra Railway between Coleborne Avenue, Ellen Subway and 195-235 Hurstville Road, Mortdale (Lot 100, DPI141151).
- (g) Rezone rear portion of Lot 4 & 5, DP 7814 (No 279) Rocky Point Road, Sans Souci, which has been sold off by Telstra from SP2- Infrastructure to R2 – Low Density Residential
- (h) Delete the RE2 Private Recreation zone and associated land use tables from Kogarah LEP 2012.
- (i) Introduce a new E2 Environmental Conservation zone and land use table in accordance with the Open Space Review.
- (j) Rezone the following that are in the ownership of key infrastructure and educational providers to SP2 Infrastructure to reflect their current use:

Affected Properties	Proposed Zoning
Block bounded by Palmerston Street, Victor	SP2 – Educational
Street, Gladstone Street and Victoria Street,	Establishments
Kogarah	
Nos 30-38 Belgrave Street and Nos 4-10 South	SP2 – Health Services
Street, Kogarah	Facilities
Nos 70-72 and Nos 80-82 Jubilee Avenue, Nos 91-	SP2 – Health Services
105 and 109-111 Rocky Point Road and 40-46 &	Facilities
52 Ercildoune Avenue, Beverley Park	
Nos 17-19 Broughton Street, Sans Souci	SP2 – Educational
	Establishments
No 170 Connells Point Road, Connells Point	SP2 – Educational
	Establishments
29A Greenacre Road, South Hurstville	SP2 – Educational
	Establishments
Lot I, DP122877 & Lot I, DP122875 (known as	SP2 – Educational
No 30 Maher Street), Hurstville	Establishments
Nos 51-69 Woids Avenue, No 50 Bellevue Parade	SP2 – Educational
and No 56 Bellevue Parade, Allawah	Establishments
Part of No 4 & 10 Water Street, Sans Souci	SP2 – Emergency Services
	Facilities

- (k) Rezone sites that are in the ownership of Kogarah City Council and/or the Crown which are utilised as open space to Zone REI – Public Recreation in accordance with the recommendations of the Open Space Review.
- Rezone sites that are currently zoned REI Public Recreation but are not utilised as open space to a more appropriate zone in accordance with the recommendations of the Open Space Review.
- (m)Amend Schedule 4 to reclassify the following land from "community" land to "operational" land:
  - No IA Stuart Street, Blakehurst (Lot 2, DP794233);
  - 21A Queens Road, Connells Point (Lot E, DP 373733);
  - No 8A Wyong street, Oatley (Lot 15, DP 746853); and

# PART 2 EXPLANATION OF PROVISIONS

The Planning Proposal incorporates a number of general amendments to Kogarah LEP 2012.

This section sets out the means through which the objectives described in Part I will be achieved, in the form of controls on development in an LEP.

To achieve the objectives outlined in Part I this Planning Proposal seeks to amend Kogarah Local Environmental Plan 2012 (KLEP) as follows:

#### 2.1 Amendments to Written Instrument – Kogarah LEP 2012

A number of changes are proposed to Clauses within the written LEP instrument.

Some of these changes relate to amendments to existing clauses, while it is also proposed to insert a number of new clauses, including a new Local Provision which aims to encourage seniors housing in the form of self-contained dwellings so as to increase the supply and diversity of housing that meets the needs of seniors in the R2 - Low Density Residential zone.

Table I below provides an overview of the changes proposed to the written instrument, Kogarah LEP 2012:

Relevant Clause (KLEP 2012)	Proposed Amendment	Refer to
2.1 Land use zones	<ul> <li>Delete the following zone/s from KLEP</li> <li>2012: <ul> <li>E4 – Environmental Living</li> <li>RE2 – Private Recreation</li> </ul> </li> <li>Introduce the following zones into KLEP</li> <li>2012: <ul> <li>R4 – High Density Residential</li> <li>B6 – Enterprise Corridor</li> <li>E2 – Environmental Conservation</li> </ul> </li> </ul>	Section 2.2 below for further discussion on the land use zones. <b>Appendix I</b> for draft Land Use Tables, as amended
2.5 Additional permitted uses for particular land	This clause refers to a Schedule (Schedule I) at the end of the Plan and states that certain development on certain land nominated in the Schedule is permitted even though the development is not included in the Land Use Table for the zone. There are no changes proposed to Clause 2.5, however significant amendments are	Section 2.5 below for further discussion on the amendments to Schedule I – Additional Permitted Uses. Appendix 2 for discussion on

#### Table I: Overview of Amendments to Kogarah LEP – Written Instrument

Relevant Clause	Proposed Amendment	Refer to
(KLEP 2012)	proposed to Schedule I – Additional Permitted Uses.	review of Schedule I and Schedule I as proposed to be amended.
Land Use Table	<ul> <li>Make changes to the following Land Use Tables</li> <li>Zone R2 – Low Density Residential</li> <li>Zone R3 – Medium Density Residential</li> <li>Zone IN2 – Light Industrial</li> <li>Zone SP2 – Infrastructure</li> <li>Zone RE1 – Public Recreation</li> <li>Introduce into KLEP 2012 Land Use Tables for the following zones:</li> <li>Zone R4 – High Density Residential</li> <li>Zone B6 – Enterprise Corridor</li> <li>Zone E2 – Environmental Conservation</li> </ul>	Section 2.3 below for further discussion on the land use tables <b>Appendix I</b> for draft Land Use Tables, as amended.
PART 3 EXEMPT A	ND COMPLYING DEVELOPMENT	
3.1 Exempt development	This clause allows certain minor development to be undertaken without development specified by the Codes SEPP. Schedule 2 – Exempt Development identifies development that was not included in the Codes SEPP that is considered to have minimal environmental impact. There are no changes proposed to Clause 3.1, however amendments are proposed to Schedule 2 – Exempt Development to align with the amendments made to the Codes SEPP in February 2014.	Section 2.6 below for further discussion on the amendments to Schedule 2 – Exempt Development. Appendix 3 for Schedule 2, as amended

Relevant Clause	Proposed Amendment	Refer to
(KLEP 2012)	DEVELOPMENT STANDARDS	
4.1 Minimum	This clause indicates the minimum lot size	Section 2.4
subdivision lot size	requirements for the subdivision of land. The various minimum lot sizes are shown on the <u>Lot Size Map</u> .	below for further discussion on the amendments to Clause 4.1
	The minimum lot sizes currently in Kogarah LEP 2012 are proposed to be amended. The intention of the amendment is to encourage the subdivision of land, to allow for smaller allotments across the LGA.	<b>Appendix 4</b> – Draft Kogarah LEP 2012 Clauses for amended clause
	<ul> <li>A review of the existing development standards relating to minimum subdivision lot size has been undertaken and it is recommended that the following amendments be made to Clause 4.1 of KLEP 2012 and the associated maps to reflect the following:</li> <li>Minimum allotment size on land zoned R2- Low Density Residential and are situated on the waterfront – 700 sq. m</li> <li>Minimum allotment size on land zoned R2- Low Density Residential and are not situated on the waterfront – 700 sq. m</li> <li>Minimum allotment size on land zoned R2- Low Density Residential and are not situated on the waterfront – 550 sq. m</li> <li>Minimum allotment size on land zoned R3- Medium Density Residential and R4 – High Density Residential – 850 sq. m</li> </ul>	4.1

Relevant Clause (KLEP 2012)	Proposed Amendment	Refer to
4.1A Minimum lot sizes for dual occupancies, multi dwelling housing, residential flat building and seniors housing	This clause identifies the minimum lot sizes required for the relevant types of development. It is proposed to amend Clause 4.1A to remove reference to dual occupancy (attached) and insert Seniors Housing into the Zone R2 - Low Density Residential with the minimum area being 1000sq. m It is proposed to insert a new clause relating to the minimum lot size for dual occupancy development (Refer to Clause 4.1B below).	Appendix 4 – Draft Kogarah LEP 2012 Clauses for amended clause 4.1A
4.1B Minimum lot sizes for dual occupancy	Insert a new clause relating to the minimum lot size for dual occupancy development. The objective of this clause is to provide for housing diversity and affordability in residential zones. The clause introduces a M <u>inimum Lot Sizes for Dual Occupancy Development Map</u> which identifies the minimum lot sizes for dual occupancy development. It is proposed that dual occupancy development will be permitted on lots greater than 650sq. m for allotments in Zone R2 – Low Density Residential and R3 – Medium Density Residential, with the exception of properties fronting the foreshore and within a Heritage Conservation Area (HCA), where the minimum allotment size is 1000sq. m Dual occupancy (detached) will only be permitted on allotments that have 2 road frontages and each dwelling must have frontage to a road.	Section 2.10.4 below for detailed discussion Appendix 4 – Draft Kogarah LEP 2012 Clauses for new clause 4.1B

Relevant Clause	Proposed Amendment	Refer to
(KLEP 2012) 4.1C Minimum subdivision lot size for dual occupancy development	It is proposed to insert a new clause relating to the minimum subdivision requirements for dual occupancy development. The objective of this clause is to ensure that dwellings on lots created by the subdivision of a dual occupancy development do not exceed the maximum permissible FSR for the site.	Appendix 4 – Draft Kogarah LEP 2012 Clauses for new clause 4.1C
4.3 Height of buildings	<ul> <li>This clause was previously not adopted by Council.</li> <li>A thorough review of the height requirements for the LGA has been undertaken and it is proposed to now adopt the clause relating to Height of Buildings.</li> <li>Generally, the height of buildings within each zone are proposed to be as follows:</li> <li>R2 – Low Density zone – 8.5m</li> <li>R3 – Medium Density zone – 9m – 21m</li> <li>R4 – High Density zone – 33m</li> <li>B1 – Neighbourhood Centre zone – 9m</li> <li>B2 – Local Centre zone – 21m</li> <li>B4 – Mixed Use zone – 39m</li> <li>B6 – Enterprise Corridor zone – 21m</li> <li>IN2 – Light Industrial – 10m</li> <li>SP2 – Infrastructure – no height requirements</li> <li>RE1 – Public Recreation zone – no height requirements</li> <li>E2 – Environmental Conservation zone – no height requirements</li> <li>It should be noted that for some areas within zones, building heights are proposed to differ. These are outlined in further detail in the Kogarah 2031 Housing Strategy.</li> </ul>	Refer to Kogarah 2031 Housing Strategy. Appendix 4 – Draft Kogarah LEP 2012 Clauses for new clause 4.3.

Relevant Clause (KLEP 2012)	Proposed Amendment	Refer to
4.4 Floor space ratio	This clause was previously not adopted by Council. A thorough review of the Floor space ratio (FSR) requirements for the LGA has been undertaken and it is proposed to now adopt the clause relating to Floor space ratio. Generally, the floor space ratio within each zone are proposed to be as follows: R2 – Low Density zone – consistent with sliding scale requirements which allow a maximum of 0.55:1 (see further discussion in below – refer to clause 4.4A) R3 – Medium Density zone – 0.7:1 – 2:1 R4 – High Density Residential – 4:1 B1 – Neighbourhood Centre zone – 1:1 - 2:1 B2 – Local Centre zone – 1.3:1 – 3:1 B4 – Mixed Use zone – 4.5:1 B6 – Enterprise Corridor zone – 2.5:1 IN2 – Light Industrial zone – 1:1 SP2 – Infrastructure – no FSR requirements RE1 – Public Recreation zone – no FSR requirements E2 – Environmental Conservation zone – no FSR requirements W2 – Recreational Waterways zone – no FSR requirements It should be noted that for some areas within these zones the FSR differs. A detailed discussion of these areas/sites is included in the Kogarah 2031 Housing Strategy.	Section 2.4.2 below for discussion on FSR and also the Kogarah 2031 Housing Strategy. <b>Appendix 4</b> – Draft Kogarah LEP 2012 Clauses for new clause 4.4
4.4A Exceptions to floor space ratio for residential accommodation in the R2 – Low Density Residential zone	This is a new clause specific to Kogarah to retain the sliding scale FSR requirements for development in the R2- Low Density Residential zone that are currently contained in Kogarah DCP 2013.	Section 2.4.2 below for further discussion Appendix 4 – Draft Kogarah LEP 2012 Clauses for new clause 4.4A

Relevant Clause (KLEP 2012)	Proposed Amendment	Refer to
4.5 Calculation of floor space ratio and site area	This clause was previously not adopted by Council.	<b>Appendix 4</b> – Draft Kogarah LEP 2012
	This clause provides a method of calculating FSR in a consistent manner by defining FSR and setting out rules for the calculation of site area for the purposes of applying permitted FSRs.	Clauses for new clause 4.5
	The Department of Planning's LEP Practice Note (PN08-001) requires that this clause be adopted if clause 4.4 is adopted.	
	As it is proposed to adopt Clause 4.4, it is now proposed to insert the Standard Instrument LEP clause with no variations into Kogarah LEP 2012	
PART 5 – MISCELL	ANEOUS PROVISIONS	
5.2 Classification and reclassification of public land	This clause enables Council to classify or reclassify land.	Section 2.13 for discussion on classification of
	All Council owned land is required to be classified as 'community' or 'operational' land and is identified in Schedule 4 of Kogarah LEP 2012.	land <b>Appendix 5</b> – Reclassification of Council
	It is proposed to amend Schedule 4 – Classification and reclassification of public land to reclassify three (3) sites which are proposed to be reclassified from "community" to "operational" land.	owned land
5.3 Development	This clause only relates to the land which	Appendix 4 –
near zone boundaries	is required under the Practice Note, being the SP2 Infrastructure zone.	Draft Kogarah LEP 2012 Clauses for draft
	This clause allows land zoned SP2 Infrastructure to be developed using land uses of the adjacent zone at a relevant distance, determined by Council.	clause 5.3
	At this stage it is recommended that all other zones be excluded from the clause.	
	It is proposed to review Clause 5.3 to remove reference to Zone E4 –	

Relevant Clause (KLEP 2012)	Proposed Amendment	Refer to
	Environmental Living and include reference to new zones, being the Zones R4 – High Density Residential and B6 – Enterprise Corridor The Zone E2 – Environmental Conservation has already been included in Clause 5.3(3)(a).	
5.6 Architectural roof features	This clause was previously not adopted by Council This Clause specifies that roof features which are decorative elements are permitted, with consent, even if they exceed the heights shown on the Height of Buildings Map. Any roof features must not include floor space area. It is proposed to now adopt the clause relating to architectural roof features.	Appendix 4 – Draft Kogarah LEP 2012 Clauses for new clause 5.6
	NAL LOCAL PROVISIONS	
6.7 Location of sex	This Clause aims to ensure that	Appendix 4 –
services premises	<ul> <li>development for the purposes of sex services premises minimises land use conflicts and amenity impacts.</li> <li>The Clause requires separation from residential zones and public transport nodes and prohibits sex services premises near or in view of sensitive land uses such as schools, parks and child care centres.</li> <li>This clause is proposed to be amended by removing reference to Zone E4 – Environmental Living and including reference to Zone R4 – High Density Residential and Zone E2 – Environmental Conservation.</li> </ul>	Draft Kogarah LEP 2012 Clauses for amended clause 6.7
6.8 Seniors housing: self- contained	Council is seeking to provide additional opportunities in the waterfront areas to allow self-contained dwellings (as defined	Section 2.10.5 for further discussion
dwellings	by the SEPP – Housing for Seniors or People with a Disability 2004) in all parts of the LGA, without the need for an	<b>Appendix 4</b> – Draft Kogarah

Relevant Clause (KLEP 2012)	Proposed Amendment	Refer to
	assessment against the locational requirements in the SEPP. This is a new local provision that aims to encourage seniors housing in the form of self-contained dwellings so as to increase the supply and diversity of housing that meet the needs of seniors in the R2 – Low Density Residential zone.	LEP 2012 Clauses for proposed local provision, clause 6.8.
6.9 Development in the Zone B6 – Enterprise Corridor	The introduction of the B6 – Enterprise Corridor aims to ensure that bulky goods retail is clustered at a highly accessible location within close proximity to the Major Centre. Residential uses are also proposed to be permissible in this zone, however as the objective of the B6 – Enterprise Corridor zone is to encourage the redevelopment of commercial/bulky goods retailing development it is proposed to limit the amount of residential permitted in this zone. It is proposed to introduce a local provision to:	Appendix 4 – Draft Kogarah LEP 2012 Clauses for proposed local provision, clause 6.9
	(a) limit the amount of residential development to no more than 65% of the total gross floor area of the proposed development, and	
	(b) require that developments have a minimum ground floor commercial/retail/bulky goods floor plate of 500 square metres.	
SCHEDULES		
Schedule I Additional permitted uses	Schedule I – Additional permitted uses identifies land that certain development is permitted on even though the development is not included in the Land Use Table for the zone. A review of the sites identified in Schedule I has been undertaken.	Section 2.5 below for further discussion Appendix 2 – review of Schedule I – Additional Permitted Uses

Relevant Clause (KLEP 2012)	Proposed Amendment	Refer to
Schedule 2 – Exempt development	<ul> <li>Wide ranging amendments were introduced to State Environmental Planning Policy (Exempt and Complying Development Codes) 2008 (Codes SEPP) on 22 February 2014. These amendments included additional Exempt and Complying provisions.</li> <li>In accordance with clause 1.9 and 1.10 of the Codes SEPP these amendments have superseded some of the provisions of KLEP 2012, including the Advertising provisions.</li> <li>A review of the Exempt Development provisions contained in Kogarah LEP 2012 has been undertaken to remove duplication.</li> </ul>	Appendix 3 – Amendments to Schedule 2 - Exempt Development
Schedule 4 – Classification and reclassification of public land	It is proposed to amend Schedule 4 to include thee (3) additional sites under Part I (Land classified, or reclassified, as operational land – no interests changed)	Section 2.13 below for further discussion Appendix 5 – Reclassification of Council owned land
Schedule 5 – Environmental Heritage	It is proposed to amend Schedule 5 to delete Item No II 17 Mortdale Railway Station and car sheds, Mortdale being Lot 100, DP1141151.	Section 2.7 below for further discussion

# 2.2 Amendments to Land Use Zones – Kogarah LEP 2012

As outlined in Table I above the following amendments are proposed to the Land Use Zones:

Delete the following zone/s from KLEP 2012:

- E4 Environmental Living
- RE2 Private Recreation

Introduce the following zones into KLEP 2012:

- R4 High Density Residential
- B6 Enterprise Corridor
- E2 Environmental Conservation

The following zones are proposed to be deleted for the reasons outlined below:

#### 2.2.1 Deletion of the Zone E4 – Environmental Living zone

A review of the current E4 – Environmental Living zone has been undertaken as part of the development of the Kogarah 2031 Housing Strategy.

The E4 – Environmental Living zone was introduced into the conversion of KLEP 1998 to the Standard Instrument LEP as a solution to identifying land previously identified under KLEP 1998 as Waterfront Scenic Protection Area (WSPA) and Foreshore Scenic Protection Area (FSPA), which prohibited dual occupancy development.

The prohibition to dual occupancy development in the previous Foreshore Scenic Protection Areas (FSPA) and Waterfront Scenic Protection Areas (WSPA) was introduced in 2004 in response to previous dual occupancy development that had been undertaken in accordance with the then State Policy – Sydney Regional Environmental Plan No 12 – Dual Occupancy (SREP 12).

When dual occupancy development was first introduced through SREP 12 it was essentially unconstrained. This resulted in community concern because of both the large number of dual occupancies being built and the poor design outcomes that were often involved.

The preparation of Kogarah LEP 2013 represented a conversion of the then Kogarah LEP 1998, and as such a review of dual occupancy development controls was not undertaken at that time.

The future ability of our community to age-in-place will depend on the availability of alternative housing types across the LGA and policies to support alternative housing types would allow older residents to redevelop their land to provide a more suitable form of accommodation, whilst not being financially prohibitive.

As well as an ageing population, younger residents and first home buyers are also creating pressure on the LGA's housing stocks. Changing perspectives in housing density are creating a shift in housing demand – research undertaken in other LGAs

indicates that the motive for residents to redevelop their land for dual occupancy has changed.

Also, in the past 20 years, Sydney property prices have risen considerably, placing increased pressure on first home buyers, young families and older people looking to downsize and have funds left over for their retirement.

There is an increasing demand for dual occupancy development in all areas across the LGA and Council is now proposing to permit dual occupancy development in those areas which were previously classified as FSPA and WSPA (zoned E4 – Environmental Living under KLEP 2013).

As a result the E4 – Environmental Living zone is proposed to be removed and replaced with the R2 – Low Density Residential zone, which permits dual occupancies, subject to sites meeting the minimum allotment requirements.

The Land Zoning Map (LZM) has been amended to reflect this change.

# 2.2.2 Deletion of the Zone RE2 – Private Recreation Zone

Under Kogarah LEP 2012, the RE2 – Private Recreation zone applies to one site in South Hurstville, being 29A Greenacre Road (former South Hurstville Bowling Club). The subject site has been recently sold to the Catholic Archdiocese of Sydney, and they intend to redevelop the site for use as an educational establishment.

It is considered appropriate that the zone should reflect the future use of the site and as such it is proposed to rezone No 29A Greenacre Road, South Hurstville to SP2 – Educational Establishment.

Accordingly, the RE2 – Private Recreation zoning is now redundant and it proposed to be deleted from Kogarah LEP 2012.

The Land Zoning Map (LZM) has been amended to reflect this change.

#### 2.2.3 Introduction of the Zone R4 – High Density Residential zone

The R4 – High Density Residential zone is generally intended for areas where primarily high density housing is to be provided. Other additional uses that provide facilities or services to residents are also included.

Council is proposing to apply the R4 – High Density Residential zone to land surrounding the Kogarah and Hurstville Town Centres, where residents can readily access services and public transport.

The zone aims to revitalise areas for high density living, close to public transport, hospitals, employment opportunities and shopping. This will ensure that more people can live in walking distance of such centres and, with more people living in such centres, a more lively and active atmosphere can be created in these centres.

In the R4 zone, residential flats are appropriate and encouraged to create a more dense urban form than the other residential zones. It is proposed in the R4 – High Density zone to have heights up to 33m and a floor space ratio (FSR) of 4:1.

The zone also allows other housing options, such as multi-dwelling housing and uses compatible with the residential neighbourhood including child care centres, neighbourhood shops and places of public worship.

A copy of the Land Use Table for the Zone R4 – High Density Residential zone is included at **Appendix I – Draft Land Use Tables**.

The areas proposed to be zoned R4 – High Density Residential are identified in the Figures below.

Kogarah Town Centre



Figure 1: Existing zoning KLEP 2012 (Kogarah)



Figure2: Proposed R4 – High Density Residential Zone (Kogarah)

#### Hurstville Town Centre

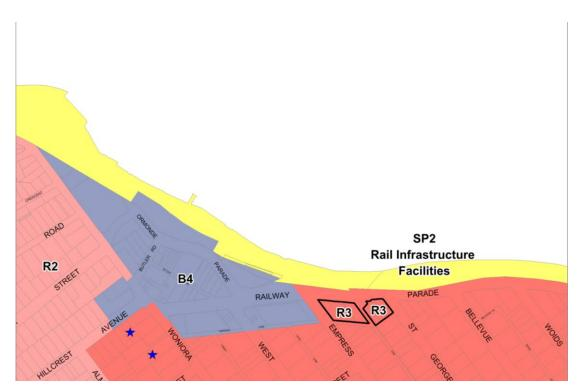


Figure 3: Existing zoning KLEP 2012 (Hurstville)

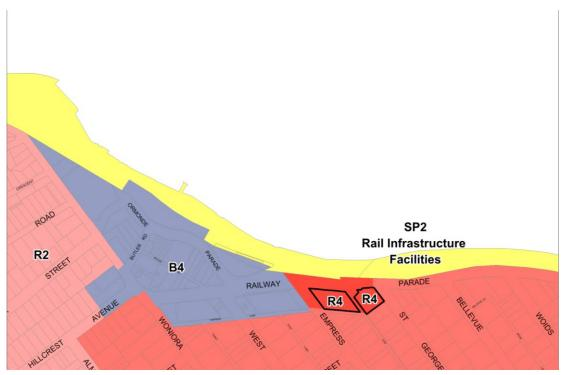


Figure 4: Proposed R4 – High Density Residential zone (Hurstville)

# 2.2.4 Introduction of the Zone B6 – Enterprise Corridor

Consistent with the Kogarah Employment Lands and Economic Development Strategy, prepared by SGS Economics and Planning completed in March 2013, it is proposed to introduce a Zone B6 - Enterprise Corridor zone along the Princes Highway between Westbourne Street and Jubilee Avenue, plus half of the block (the former 'White Castle' site) between Francis and Westbourne Streets (Action 5.1).

The B6 - Enterprise Corridor zone enables a mix of employment uses including business, office and light industrial as well as bulky goods retailing.

A *B6 Enterprise Corridor* in the Standard Instrument LEP is a zone that allows employment uses (usually low value), is suited to main road type areas, away from centres and can allow residential. The objectives of the zone are:

- To promote businesses along main roads and to encourage a mix of compatible uses.
- To provide a range of employment uses (including business, office, retail and light industrial uses).
- To maintain the economic strength of centres by limiting retailing activity.

It is considered that the proposed B6 - Enterprise Corridor zone will ensure that the existing non-conforming uses currently situated along the Princes Highway become permissible within the zone, while encouraging a mix of compatible business uses and reinforcing the corridor as a commercial/employment precinct with residential development above.

It will also ensure that bulky goods retail is clustered at a highly accessible location within close proximity to the Major Centre. Residential uses are also proposed to be permissible in this zone, however as the objective of the B6 – Enterprise Corridor zone is to encourage the redevelopment of commercial/bulky goods retailing development it is proposed to limit the amount of residential permitted in this zone.

It is proposed that the built form in this zone be large floor plate commercial at ground floor with residential development stepped up and away from the Highway frontage (maximum height of 21m). The overall FSR is proposed to be 2:1.

A minimum of 0.7:1 commercial floor space will be required to ensure that the objectives of the zone are realized. In this regard, it is proposed to introduce a local provision to limit the amount of residential development to no more than 65% of the total gross floor area of the proposed development:

#### 6.9 Development in Zone B6 – Enterprise Corridor

(1) The objectives of this clause is to provide for the viability of development in the Zone B6 Enterprise Corridor and to maintain opportunities for business and retail types that are suited to high exposure locations while ensuring that centres remain the focus for business and retail activity.

- (2) This clause applies to land in Zone B6 Enterprise Corridor.
- (3) Development consent must not be granted to the erection of a building on land in Zone B6 Enterprise Corridor unless the consent authority is satisfied that no more than 65% of the gross floor area of the building will be used as shop top housing.
- (4) Development consent must not be granted for development of a land use, other than shop top housing, that would result in an individual unit floor plate with a gross floor area of less than 500 square metres.

A copy of the Land Use Table for the Zone B6 – Enterprise Corridor is included at **Appendix I – Draft Land Use Tables.** 

The area proposed to be zoned B6 – Enterprise Corridor is identified in the Figures below.



Figure 5: Existing zoning KLEP 2012 (Princes Highway Enterprise Corridor)



Figure 6: Proposed B6 – Enterprise Corridor

# 2.2.5 Introduction of Zone E2 – Environmental Conservation

Council has become aware of a private property within the LGA that has been identified as containing significant high quality vegetation/bushland.

In order to ensure that this existing high quality vegetation is protected, it is proposed to introduce a Zone E2 – Environmental Conservation zone into the Kogarah LEP 2012. The objective of this zone is:

- To protect, manage and restore areas of high ecological, scientific, cultural or aesthetic values.
- To prevent development that could destroy, damage or otherwise have an adverse effect on those values.

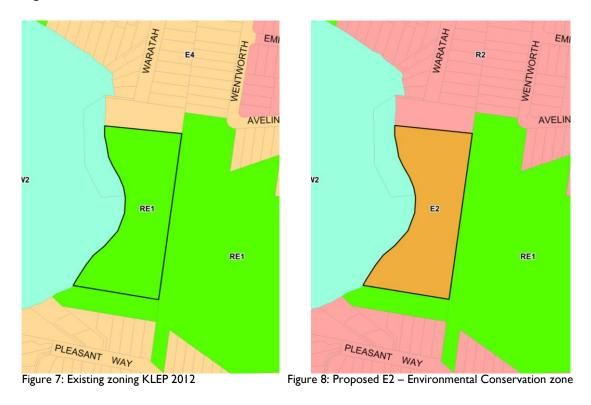
The following uses are proposed to be permitted with consent in Zone E2:

- Environmental facilities
- Flood mitigation works
- Information and education facilities
- Jetties
- Roads

Environmental protection works are proposed to be permitted without consent. All other land uses will be prohibited.

A copy of the Land Use Table for the Zone E2 – Environmental Conservation is included at **Appendix I – Draft Land Use Tables.** 

The area proposed to be zoned E2 – Environmental Conservation is identified in the Figures below.



# 2.3 Amendments to Land Use Tables – Kogarah LEP 2012

As part of the review of Kogarah LEP 2012, a review has been undertaken with respect to the permissible and prohibited land uses within each of the existing zones.

The existing land use tables within KLEP 2012 represented a direct conversion of the land uses from the previous planning instrument Kogarah LEP 1998.

It is considered that the changes proposed are minor and are summarised in Table 2 below. The land use tables, as proposed to be included in Kogarah LEP 2012 are included at Appendix 1.

Zone	Proposed	Discussion
	Amendment	
Zone R2 – Low Density Residential	Delete dual occupancies (attached) from <b>Permitted</b> with consent and replace with dual occupancies	Dual occupancy development, both attached and detached are proposed to be permitted in the R2 – Low Density Residential zone. Clause 4.1B provides a despite provision
		which restricts development for the purposes of a dual occupancy (detached) unless the lot has 2 road frontages and each dwelling has frontage to a road. In this regard, they are restricted to corner sites or sites with rear lane access.
	Insert health consulting rooms in <b>Permitted</b> with consent	<ul> <li>health consulting rooms is defined as premises comprising one or more rooms within (or within the curtilage of) a dwelling house used by not more than 3 health care professionals at any one time.</li> <li>It is considered that the use is consistent with the objectives of the zone.</li> </ul>
	Insert seniors housing in <b>Permitted with</b> consent	Seniors housing has been inserted as a permitted use so as to allow the development proposed to be permitted by the local provision.
		Seniors housing is otherwise permitted in the R2 zone in accordance with the requirements of the SEPP
Zone R3 – Medium	Delete dual occupancies (attached)	See comment above related to dual occupancy development

#### Table 2: Review of existing land use tables

Zone	Proposed	Discussion
	Amendment	
Density Residential	from <b>Permitted</b> <b>with consent</b> and replace with <i>dual</i> <i>occupancies</i>	
Zone BI – Neighbourhood Centre	No changes proposed	
Zone B2 – Local Centre	No changes proposed	
Zone B4 – Mixed Use	No changes proposed	
Zone IN2 – Light Industrial	Delete child care centres and respite day care centres from <b>Prohibited</b>	These uses are considered appropriate in the zone and are now proposed to be permitted in the IN2 zone
Zone SP2 - Infrastructure	Insert public administration building in <b>Permitted with</b> consent	<ul> <li><b>public administration building</b> is defined as a building used as offices or for administrative or other like purposes by the Crown, a statutory body, a council or an organisation established for public purposes, and includes a courthouse or a police station.</li> <li>This land use has been included as it is considered consistent with the objectives</li> </ul>
	Insert commercial premises in <b>Permitted with</b>	This land use has been included as it is considered consistent with the objectives of the zone. There are existing a number
	consent	of commercial uses within this zone (for example, Railway Lands at Kogarah which would otherwise become an existing use over this zone).
Zone REI – Public Recreation	Insert registered club in Permitted with consent	This land use has been included as it is considered consistent with the objectives of the zone and would only be permitted in accordance with a Plan of Management.

# 2.4 Amendments to Part 4 – Principal development standards

#### 2.4.1 Minimum subdivision lot size

The intention of the amendment is to encourage the subdivision of land, to allow for smaller allotments across the LGA.

Clause 4.1 – Minimum subdivision lot size of Kogarah LEP 2012 sets out the minimum lot sizes that apply to the subdivision of land. It allows Council to state the minimum allotment sizes for specific types of development within specific zones.

Previously, in the conversion of KLEP 1998 to the SILEP (Kogarah LEP 2012), Council included the minimum subdivision lot sizes as a conversion across from provisions contained in the relevant Development Control Plans. These ranged from 600sqm – 850sqm in the E4 – Environmental Living zone, 500sqm – 600sqm in the R2 – Low Density Residential zone and 850sqm – 900sqm in the R3- Medium Density Residential zone.

The subdivision requirements increased within the range above, depending on the adjoining zone. The existing requirements also included a minimum lot depth and a minimum lot width.

Kogarah's current requirements are generally more onerous than other Council areas across Metropolitan Sydney. As outlined above, in the past 20 years, Sydney property prices have risen considerably, and the values of land throughout the Kogarah LGA have increased considerably.

A review of the existing development standards relating to minimum subdivision lot size has been undertaken and it is recommended that the following amendments be made to Clause 4.1- Minimum subdivision lot size of KLEP 2012 and the associated maps to reflect the following:

- Minimum allotment size on land zoned R2- Low Density Residential and are situated on the waterfront – 700sqm (Q)
- Minimum allotment size on land zoned R2- Low Density Residential and are not situated on the waterfront – 550sqm (K)
- Minimum allotment size on land zoned R3- Medium Density Residential and R4

   High Density Residential 850sqm (S)

It is also proposed that if the allotment is a battle-axe lot or other lot with an access handle, then the area of the access handle and any right of carriageway will not be included in calculating the allotment size, and this area will need to be in addition to the minimum allotment size.

The new requirements will provide opportunities for land owners with larger blocks to subdivide their land. Any development on the subdivided allotment would still

need to comply with FSR, setback and height requirements. A copy of the clause, as proposed, is included at **Appendix 4 – Draft Kogarah LEP 2012 Clauses.** 

# 2.4.2 Floor Space Ratio (FSR)

Kogarah LEP 2012 does not include floor space ratios (FSR). At the time of preparing Kogarah LEP 2012, Council resolved not to include FSR as a development standard in the LEP due to:

- the use of building envelope controls for some centres;
- the complexity of mapping FSR for areas such as Kogarah Town Centre where there was a difference in the definition of gross floor area from the standard instrument definition; and
- the flexibility afforded by retaining the FSR in a Development Control Plan.

Subsequently, the Department of Planning allowed KLEP 2012 to be made without the inclusion of FSR.

The gazettal of Environmental Planning an Assessment Amendment Act 2012 on 1 March 2013 included changes to the purpose, status and content of DCPs.

Specifically, the Amendment Act returns the status of DCPs as a guideline and confirms the status of LEPs as the primary statutory planning document for an area – providing permissibility of land uses in a particular zone and principle development standards (for example, height, floor space ratios and subdivisions standards).

With the current review of Kogarah LEP 2012 and the development of the Kogarah 2031 Housing Strategy, it was considered appropriate to include FSR as a development standard in the LEP, consistent with the Standard Instrument LEP.

#### FSR – R2 Low Density Residential Zone

Kogarah Development Control Plan 2013 (Kogarah DCP 2013) contains a sliding scale FSR for development in the R2 – Low Density Residential zone. The sliding scale FSR calculator allows a maximum FSR of 0.55:1 for sites <651sqm, and is reduced as the site area of the allotment increases (For example a 1500sqm site has a FSR of 0.35:1).

The only area currently zoned R2 – Low Density Residential where the sliding scale does not apply is within the Bellevue Estate, which is bounded by Bellevue Parade, Russell Lane, Burraneer Close and First Avenue, Hurstville. The majority of the allotments in this precinct are narrow sites with an average site area of approximately 300sqm. In developing the FSR controls for this precinct, it was considered appropriate to provide a bonus 0.05:1 FSR (maximum FSR of 0.6:1) to enable adequate internal amenity and functional building design. It is proposed to retain the 0.6:1 maximum FSR for those sites within the Bellevue Estate.

Accordingly, it is proposed to include a specific clause into Kogarah LEP 2012 that retains the current FSR requirements in the R2- Low Density Residential zone:

# 4.4A Exceptions to floor space ratio for residential accommodation in the R2 – Low Density Residential zone

- (1) The objectives of this clause are as follows:
  - (a) to ensure that the bulk and scale of development is compatible with the size of the allotment,
  - (b) to promote good residential amenity.
- (2) This clause applies to land zoned R2 Low Density Residential
- (3) Despite clause 4.4(2) the maximum floor space ratio for residential accommodation is not to exceed the floor space ratio applicable to the site area of the land on which the development is situated.

Site Area	Maximum Floor Space Ratio
<650 square metres	0.55:1
650-800 square metres	[[[(lot area - 650) × 0.3] + 357.5]/lot area]: l
801-1000 square metres	[[[(lot area – 800) x 0.2]+402.5]/lot area]: l
1001-1500 square metres	[[[(lot area – 1000)x0.15]+442.5]/lot area]:1
>1500 square metres	[[(lot area – 1500)x0.1]+517.5]/lot area]:1.

(4) Despite clause 4.4A(3) the maximum floor space ratio for residential accommodation for land identified as Area 1 on the <u>Floor Space Ratio Map</u> is not to exceed 0.6:1.

# 2.5 Amendments to Schedule I – Additional Permitted Uses

As outlined in **Table I** above, Schedule I – Additional permitted uses identifies land that certain development is permitted on even though the development is not included in the Land Use Table for the zone.

Schedule I generally reflected those properties which were subject to the previous Clause 22A of Kogarah LEP 1998, which permitted villas, townhouses, terrace houses and detached dual occupancy development in the Residential 2(a) zone under specific conditions. Prior to the amendment, these types of development were not permitted in the Residential 2(a) zone.

Kogarah LEP 2012 represented a conversion of the then current requirements in Kogarah LEP 1998 and Schedule I generally reflected those sites under which development would have been permitted in accordance with Clause 22A of LEP 1998.

Council has now undertaken a detailed review of those provisions contained in Schedule I and a detailed discussion relating to each property is included in **Appendix 6 – Review of Schedule I – Additional Permitted Uses.** 

A summary of the amendments are listed in Tables 3- below.

# 2.5.1 Amendments to Schedule I, Clauses I - 15

The sites identified in Clauses I-15 represented those sites that were existing nonconforming uses (for example, hotel or motel accommodation in the R2 – Low Density zone). The majority of these sites were converted across from KLEP 1998 and represent sites which had existed prior to the gazettal of KLEP 1998.

The majority of sites identified are now proposed to be rezoned and as such the current uses will be permitted in the zone.

A summary table and detailed discussion relating to each of the sites is included at **Appendix 6**.

The recommendations relating to each property is summarised in Table 3 below:

Address	Summary	Recommendation
I. Use of certain land at 36 Bunyala Street, Blakehurst	Proposed to be rezoned from R2 – Low Density Residential to R3 – Medium Density Residential. Motel use is permitted in the R3 zone.	Remove from Schedule I
2. Use of certain land at 916-918 King Georges Road, Blakehurst	Existing zoning to be retained. Additional permitted use is proposed to be retained.	Retain in Schedule I
3. Use of certain land at 513 Princes Highway, Blakehurst	Proposed to be rezoned from R2 – Low Density Residential to R3 – Medium Density Residential. Hotel or motel accommodation is permitted in the R3 zone.	Remove from Schedule I
4. Use of certain land at 47, 47A, 47B, 47C, 47D and 47E Terry Street, Blakehurst	Proposed to be rezoned from R2 – Low Density Residential to R3 – Medium Density Residential. Multi- dwelling housing will be permitted in the R3 zone.	Remove from Schedule I
5. Use of certain land at 59, 59A and 59B Terry Street, Blakehurst	Existing R2 – Low Density zoning is to be retained however it is unlikely that the subject sites will be redeveloped for multi-dwelling housing on the	Remove from Schedule I

#### Table 3: Review of Schedule I, Clauses I-15

Address	Summary	Recommendation
	consolidated sites.	
6. Use of certain land at 63-67 Terry Street, Blakehurst.	Existing R2 – Low Density zoning is to be retained however it is unlikely that the subject sites will be redeveloped for multi-dwelling housing on the consolidated sites.	Remove from Schedule I
7. Use of certain land at 71-73 Jubilee Avenue, Carlton	Proposed to be rezoned from R2 – Low Density Residential to B6 – Enterprise Corridor. Vehicle sales or hire will be a permitted use in the B6 zone.	Remove from Schedule I
8. Use of certain land at 2-4 Short Street, Kogarah	Subject site is zoned R3 – Medium Density Residential. Health services facilities are permitted under the Infrastructure SEPP (ISEPP).	Remove from Schedule I
9. Use of certain land at 66 Letitia Street, Oatley.	The subject site is zoned R2 – Low Density Residential and has a tennis court in the rear yard, which may have previously been used for commercial purposes The use is a prohibited use in the R2 and there is no evidence to suggest that the tennis court is currently being used for commercial purposes.	Remove from Schedule I
10. Use of certain land at 11, 11A, 11B and 15 Wonoona Parade East and 5A Ada Street, Oatley	Proposed to be rezoned from R2 – Low Density Residential to R3 – Medium Density Residential. Multi- dwelling housing will be permitted in the R3 zone.	Remove from Schedule I
11. Use of certain land at 3 and 3A Torwood Street and 12 Dalkeith Street, Sans Souci	The subject sites are currently zoned R2 – Low Density Residential. No 12 Dalkeith Street is a heritage listed property and is unlikely to be redeveloped. Nos 3A is a substantial dwelling which appears to have been recently renovated. It is unlikely that these sites will be consolidated and redeveloped for	Remove from Schedule I

Address	Summary	Recommendation
	multi-dwelling housing.	
12. Use of certain land at 7 Greenacre Road, South Hurstville	Proposed to be rezoned from R2 – Low Density Residential to R3 – Medium Density Residential. Multi- dwelling housing will be permitted in the R3 zone.	Remove from Schedule I
13. Use of certain land at 16A, 18 and 18A Rickard Road, South Hurstville	Proposed to be rezoned from R2 – Low Density Residential to R3 – Medium Density Residential. Multi- dwelling housing will be permitted in the R3 zone.	Remove from Schedule I
14. Use of certain land at 12-16 The Mall and 53 Tavistock Road, South Hurstville	Proposed to be rezoned from R2 – Low Density Residential to R3 – Medium Density Residential. Multi- dwelling housing will be permitted in the R3 zone.	Remove from Schedule I
15. Use of certain land at 1-3 William Street, South Hurstville	Proposed to be rezoned from R2 – Low Density Residential to R3 – Medium Density Residential. Multi- dwelling housing will be permitted in the R3 zone.	Remove from Schedule I

# 2.5.2 Amendments to Schedule I, Clause 16

Schedule I, Clause I6 allows certain land to be used as a business premises, office premises, residential flat building and shops in zones where these land uses are generally prohibited.

The existing clause was converted across from Kogarah LEP 1998 in the preparation of the conversion Standard Instrument LEP (Kogarah LEP 2012).

A review of Schedule I, Clause I6 has been undertaken and it is now proposed to include "restaurant or café" to the list of permitted uses as it is considered that this use is consistent with the other uses identified and would allow for appropriate redevelopment of those sites identified.

A number of additional properties are proposed to be included into Clause 16, Schedule 1. These are properties that are currently purpose built business premises, but are within a zone where the existing land use is prohibited.

Table 4 below summarises the proposed changes to Schedule 1, Clause 16:

# Table 4: Review of Schedule I, Clause 16

(a) 97 Noble Street, Allawah, being Lot 50, DP 7182Site has been redeveloped - delete from Schedule 1(b)30 Jubilee Avenue, Carlton, being Lot 1, DP577628Retain in Schedule 1(c) 32 Jubilee Avenue, Carlton, being Lot 2, DP577628Retain in Schedule 1(d) 39 Jubilee Avenue, Carlton, being Lot 2, DP577628Sites are proposed to be rezoned to permit the uses identified – delete sites from Schedule 1.(e) 41 Jubilee Avenue, Carlton, being Lot 7, Section B, DP 10377,Sites are proposed to be rezoned to permit the uses identified – delete sites from Schedule 1.(f) 43 Jubilee Avenue, Carlton, being Lot 8, Section B, DP 10377,Section 8, Section B, DP 10377,(g) 45 Jubilee Avenue, Carlton, being Lot 9, Section B, DP 10377,Retain in Schedule 1(h)55 Jubilee Avenue, Carlton, being Lot 5, DP 170245Retain in Schedule 1	Address	Recommendation
(b)30 Jubilee Avenue, Carlton, being Lot 1, DP577628Retain in Schedule 1(c) 32 Jubilee Avenue, Carlton, being Lot 2, DP577628Retain in Schedule 1(d) 39 Jubilee Avenue, Carlton, being Lot 6, Section B, DP 10377,Sites are proposed to be rezoned to permit the uses identified – delete sites from Schedule 1.(e) 41 Jubilee Avenue, Carlton, being Lot 7, Section B, DP 10377,Sites are proposed to be rezoned to permit the uses identified – delete sites from Schedule 1.(f) 43 Jubilee Avenue, Carlton, being Lot 8, Section B, DP 10377,Section 8, Section B, DP 10377,(g) 45 Jubilee Avenue, Carlton, being Lot 9, Section B, DP 10377,Retain in Schedule 1(h)55 Jubilee Avenue, Carlton, being Lot 5, DP 170245Retain in Schedule 1	(a) 97 Noble Street, Allawah, being Lot 50, DP	Site has been redeveloped -
DP577628(c) 32 Jubilee Avenue, Carlton, being Lot 2, DP577628(d) 39 Jubilee Avenue, Carlton, being Lot 6, Section B, DP 10377,(e) 41 Jubilee Avenue, Carlton, being Lot 7, Section B, DP 10377,(f) 43 Jubilee Avenue, Carlton, being Lot 8, Section B, DP 10377,(g) 45 Jubilee Avenue, Carlton, being Lot 9, Section B, DP 10377,(h)55 Jubilee Avenue, Carlton, being Lot 5, DP 170245	7182	delete from Schedule I
DP577628(c) 32 Jubilee Avenue, Carlton, being Lot 2, DP577628(d) 39 Jubilee Avenue, Carlton, being Lot 6, Section B, DP 10377,(e) 41 Jubilee Avenue, Carlton, being Lot 7, Section B, DP 10377,(f) 43 Jubilee Avenue, Carlton, being Lot 8, Section B, DP 10377,(g) 45 Jubilee Avenue, Carlton, being Lot 9, Section B, DP 10377,(h)55 Jubilee Avenue, Carlton, being Lot 5, DP 170245		
(c) 32 Jubilee Avenue, Carlton, being Lot 2, DP577628(d) 39 Jubilee Avenue, Carlton, being Lot 6, Section B, DP 10377,Sites are proposed to be rezoned to permit the uses identified – delete sites from Schedule 1.(e) 41 Jubilee Avenue, Carlton, being Lot 7, Section B, DP 10377,Sites are proposed to be rezoned to permit the uses identified – delete sites from Schedule 1.(f) 43 Jubilee Avenue, Carlton, being Lot 8, Section B, DP 10377,Section 8, Section B, DP 10377,(g) 45 Jubilee Avenue, Carlton, being Lot 9, Section B, DP 10377,Retain in Schedule 1		Retain in Schedule I
DP577628(d) 39 Jubilee Avenue, Carlton, being Lot 6, Section B, DP 10377,Sites are proposed to be rezoned to permit the uses identified – delete sites from Schedule 1.(e) 41 Jubilee Avenue, Carlton, being Lot 7, Section B, DP 10377,Sites are proposed to be rezoned to permit the uses identified – delete sites from Schedule 1.(f) 43 Jubilee Avenue, Carlton, being Lot 8, Section B, DP 10377,Section 8, Section B, DP 10377,(g) 45 Jubilee Avenue, Carlton, being Lot 9, Section B, DP 10377,Retain in Schedule 1	DP577628	
Section B, DP 10377,rezoned to permit the uses identified – delete sites from Schedule 1.(e) 41 Jubilee Avenue, Carlton, being Lot 7, Section B, DP 10377,rezoned to permit the uses identified – delete sites from Schedule 1.(f) 43 Jubilee Avenue, Carlton, being Lot 8, Section B, DP 10377,(g) 45 Jubilee Avenue, Carlton, being Lot 9, Section B, DP 10377,(h)55 Jubilee Avenue, Carlton, being Lot 5, DP 170245Retain in Schedule 1		
Section B, DP 10377,rezoned to permit the uses identified – delete sites from Schedule 1.(e) 41 Jubilee Avenue, Carlton, being Lot 7, Section B, DP 10377,rezoned to permit the uses identified – delete sites from Schedule 1.(f) 43 Jubilee Avenue, Carlton, being Lot 8, Section B, DP 10377,(g) 45 Jubilee Avenue, Carlton, being Lot 9, Section B, DP 10377,(h)55 Jubilee Avenue, Carlton, being Lot 5, DP 170245Retain in Schedule 1		
Section B, DP 10377,rezoned to permit the uses identified – delete sites from Schedule 1.(e) 41 Jubilee Avenue, Carlton, being Lot 7, Section B, DP 10377,rezoned to permit the uses identified – delete sites from Schedule 1.(f) 43 Jubilee Avenue, Carlton, being Lot 8, Section B, DP 10377,(g) 45 Jubilee Avenue, Carlton, being Lot 9, Section B, DP 10377,(h)55 Jubilee Avenue, Carlton, being Lot 5, DP 170245Retain in Schedule 1		
Section B, DP 10377,rezoned to permit the uses identified – delete sites from Schedule 1.(e) 41 Jubilee Avenue, Carlton, being Lot 7, Section B, DP 10377,rezoned to permit the uses identified – delete sites from Schedule 1.(f) 43 Jubilee Avenue, Carlton, being Lot 8, Section B, DP 10377,(g) 45 Jubilee Avenue, Carlton, being Lot 9, Section B, DP 10377,(h)55 Jubilee Avenue, Carlton, being Lot 5, DP 170245Retain in Schedule 1		
Section B, DP 10377,rezoned to permit the uses identified – delete sites from Schedule 1.(e) 41 Jubilee Avenue, Carlton, being Lot 7, Section B, DP 10377,rezoned to permit the uses identified – delete sites from Schedule 1.(f) 43 Jubilee Avenue, Carlton, being Lot 8, Section B, DP 10377,(g) 45 Jubilee Avenue, Carlton, being Lot 9, Section B, DP 10377,(h)55 Jubilee Avenue, Carlton, being Lot 5, DP 170245Retain in Schedule 1		
Section B, DP 10377,rezoned to permit the uses identified – delete sites from Schedule 1.(e) 41 Jubilee Avenue, Carlton, being Lot 7, Section B, DP 10377,rezoned to permit the uses identified – delete sites from Schedule 1.(f) 43 Jubilee Avenue, Carlton, being Lot 8, Section B, DP 10377,(g) 45 Jubilee Avenue, Carlton, being Lot 9, Section B, DP 10377,(h)55 Jubilee Avenue, Carlton, being Lot 5, DP 170245Retain in Schedule 1		
Section B, DP 10377,rezoned to permit the uses identified – delete sites from Schedule 1.(e) 41 Jubilee Avenue, Carlton, being Lot 7, Section B, DP 10377,rezoned to permit the uses identified – delete sites from Schedule 1.(f) 43 Jubilee Avenue, Carlton, being Lot 8, Section B, DP 10377,(g) 45 Jubilee Avenue, Carlton, being Lot 9, Section B, DP 10377,(h)55 Jubilee Avenue, Carlton, being Lot 5, DP 170245Retain in Schedule 1	(d) 39 Jubilee Avenue, Carlton, being Lot 6,	Sites are proposed to be
<ul> <li>(e) 41 Jubilee Avenue, Carlton, being Lot 7, Section B, DP 10377,</li> <li>(f) 43 Jubilee Avenue, Carlton, being Lot 8, Section B, DP 10377,</li> <li>(g) 45 Jubilee Avenue, Carlton, being Lot 9, Section B, DP 10377,</li> <li>(h)55 Jubilee Avenue, Carlton, being Lot 5, DP 170245</li> </ul>		
Section B, DP 10377, (f) 43 Jubilee Avenue, Carlton, being Lot 8, Section B, DP 10377, (g) 45 Jubilee Avenue, Carlton, being Lot 9, Section B, DP 10377, (h)55 Jubilee Avenue, Carlton, being Lot 5, DP 170245 Retain in Schedule 1		
<ul> <li>(f) 43 Jubilee Avenue, Carlton, being Lot 8, Section B, DP 10377,</li> <li>(g) 45 Jubilee Avenue, Carlton, being Lot 9, Section B, DP 10377,</li> <li>(h)55 Jubilee Avenue, Carlton, being Lot 5, DP 170245</li> </ul>		Schedule I.
B, DP 10377, (g) 45 Jubilee Avenue, Carlton, being Lot 9, Section B, DP 10377, (h)55 Jubilee Avenue, Carlton, being Lot 5, DP 170245 Retain in Schedule 1	Section B, DP 10377,	
B, DP 10377, (h)55 Jubilee Avenue, Carlton, being Lot 5, DP 170245 Retain in Schedule 1		
170245		
170245	(b)55 lubilee Avenue Carlton being Lot 5 DP	Retain in Schedule I
(i) 115 Connells Point Road, Connells Point, being Lot E, DP302306	(i) 115 Connells Point Road, Connells Point, being Lot E, DP302306	
(j) 40 Bellevue Parade, Hurstville, being Lot 43, Section 7, DP2793		
(k) 13-15 Gray Street, Kogarah, being Lots 1 and 2, DP770957		
(I) 71 Gray Street, Kogarah, being Lots 6-8, Section B, DP976627		
(m) 4A Wyee Street, Kogarah Bay, being Lot A,	(m) 4A Wyee Street, Kogarah Bay, being Lot A,	

Address	Recommendation
DP383186	
(n) 59 Rosa Street, Oatley, being Lot 1, DP1080827	
(o) 281 Rocky Point Road, Sans Souci, being Lots 1 and 2 SP65139	
(p) 283 Rocky Point Road, Sans Souci, being Lots I and 2, SP67532	
(q) 393 Rocky Point Road, Sans Souci, being Lot D, DP25589	
(r) 395-399 Rocky Point Road, Sans Souci, being Lot D, DP25589	
(r1) 401-403 Rocky Point Road, Sans Souci, being Lots B and C, DP25589	
(s) 64 Blakesley Road, South Hurstville, being Lot 8, Section 3, DP5453	
(t) 64 Blakesley Road, South Hurstville, being Lot I, DP947432	
(u) 100 Connells Point Road, South Hurstville, being Lot 1, DP103456	
(v) 911 King Geoges Road, South Hurstville, being Lot B, DP324694	
129 Laycock Road, Hurstville Grove, being Lot I, DP178839	Additional sites to be included in Schedule I. Site is currently used as a "restaurant or café" and should be identified in the Schedule.
29 – 31 Rocky Point Road, Kogarah, being Pt: 61 DP: 6615	Both sites are currently used as shops.

# 2.5.3 Deletion of Clause 17 in Schedule 1

Clause 17 of Schedule 1 identified certain sites where development for the purpose of multi-dwelling housing is permitted. A review of the sites identified by this clause has been undertaken and it is recommended that the clause be deleted.

Table 5 below summarises the recommendations for each of the sites listed in Clause 17, Schedule 1:

Address	Recommendation
(a) 36 Bunyala Street,	The Kogarah 2031 Housing Strategy recommends
Blakehurst, being Lot 4,	rezoning of the subject site to R3 and Hotel/motel
DP 516331	accommodation is a permitted use in the R3 zone.
	<b>Recommendation:</b> Remove property from Schedule 1
(b) 243 West Street,	The subject site is currently zoned R2 – Low Density
Blakehurst, being Lot 7,	Residential and the site is 958m2 and adjoins a detached
DP 25945	dual occupancy development.
	It is considered that the subject site will have
	development potential for dual occupancy development
	under the proposed dual occupancy provisions.
	<b>Recommendation:</b> Remove property from Schedule 1
(c) 69 Homedale	There is a significant, relatively new dwelling on the
Crescent, Connells	subject site, which is adjoined by townhouses on either
Point, being Lot 213, DP	side of the property boundary. The subject site is
635022	approximately 930m2 and would allow redevelopment
	for a dual occupancy development.
	It is senside and that the summer traduce of the summer to
	It is considered that the current value of the property and dwelling would negate the redevelopment of the site
	for multi-dwelling housing (townhouses)
	for matti-dwelling housing (townhouses)
	<b>Recommendation:</b> Remove property from Schedule 1
	Recommendation. Remove property from schedule 1
(d) 56 The Boulevarde,	The Kogarah 2031 Housing Strategy recommends
Sans Souci, being Lot I,	rezoning of the subject site to R3 and Hotel/motel
DP 326110	accommodation is a permitted use in the R3 zone.
	Recommendation: Remove property from Schedule 1

#### Table 5: Clause 17, Schedule 1

# 2.5.4 Amendments to Schedule I, Clause 18

This clause replaced the requirements relating to sites identified for villa developments in the conversion of KLEP 1998 to the SILEP, Kogarah LEP 2012 and identifies those sites in the R2 – Low Density Residential zone where multi-dwelling housing up to 5m in height is permitted on sites where there is at least a 20m frontage.

A review of Clause 18 in Schedule 1 has been undertaken and Table 5 below summarises the recommendation for each of these sites. A detailed discussion of each site is included at **Appendix 6**.

Schedule	Address	Recommendation
Reference		
(a) – (e)	Nos 107 & 109 Jubilee Avenue, & Nos 113-121 Rocky Point Road, Beverley Park	Delete sites from Schedule I
(f) – (h)	139 – 155 Rocky Point Road, Beverley Park	Delete sites from Schedule 1
(i) & (t)	IA Cooleen Street & 925-927 King Georges Road, Blakehurst	Delete sites from Schedule I
(j), (k), (af) & (ag)	I-3 Heath Road & 22-22A Terry Street, Blakehurst	Delete sites from Schedule I
(l). (n), (o), (am), (an), (ao) & (aq)	<ul><li>I-5 James Street, 6-16 Vaughan Street</li><li>&amp; I-7 Water Street, Blakehurst.</li></ul>	Delete sites from Schedule I
(m), (p), (ac), (ad), (ae) & (al)	2-8 James Street & 2-8 Stuart Street & 2-4 Vaughan Street, Blakehurst	Delete sites from Schedule 1
(q), (r), (s), (ah), (ai), & (aj)	913- 919 King Georges Road & 24 – 30 Terry Street, Blakehurst	Retain sites in Schedule I
(ai) & (ak)	Nos 36 – 46 Terry Street, Blakehurst	Retain sites in Schedule I
(u), (v), (w), (y), (z) & (ap)	945 – 953 King Georges Road; 9-11 Lynwood Street and 2 Walton Street, Blakehurst	Retain sites in Schedule I
(x), (aa) & (ab)	969 King Georges Road & 9-11 Phillip Street, Blakehurst	Delete sites from Schedule I
(ar)	433-435 Princes Highway Blakehurst	Delete sites from Schedule I

#### Table 6: Review of Schedule I, Clause 18

Schedule	Address	Recommendation
Reference	214 216 Princes Highway, Cares Park	Delete sites from Schedule 1
(as)	314-316 Princes Highway, Carss Park	Delete sites from schedule 1
(at), (au) &	Nos 143-149 Connells Point Road &	Retain sites in Schedule I
(aw)	92-94 Greenacre Road, Connells	
	Point	
(av)	151 Connells Point Road, Connells	Delete sites from Schedule 1
	Point	
		Detain sites in Calesdade I
(ax)	67 & 69 Hillcrest Avenue, Hurstville Grove	Retain sites in Schedule I
	Grove	
(bb)	I-9 Hillpine Avenue, Kogarah	Retain sites in Schedule I
(bc)	61 Park Road, Kogarah Bay	Delete sites from Schedule 1
(bd)	30 & 32 Coleborne Avenue, Mortdale	Delete sites from Schedule 1
(be)	120-122 Railway Parade, Mortdale	Delete sites from Schedule I
(bf) & (bg)	II-17 Ada Street, Oatley	Delete sites from Schedule 1
() (-8)		
(bh)	23 Frederick Street, Oatley	Delete sites from Schedule 1
(bi)	I-5 Mimosa Street, Oatley	Retain sites in Schedule I
(bi)	9 10 Page Street Octor	Delete sites from Schedule 1
(bj)	8-10 Rosa Street, Oatley	Delete sites from schedule 1
(bk) & (bl)	30 – 34 Rosa Street & 38-42 Rosa	Delete sites from Schedule 1
	Street, Oatley	
(bm) & (br)	I Dalkeith Street & 81-85 Ramsgate	Retain sites in Schedule I
	Road, Sans Souci	
(bv) & (bw)	2 & 2A Torwood Street, Sans Souci	Retain sites in Schedule I
		Retain sites in Schedule 1
(bn)	9-11 Endeavour Street, Sans Souci	Retain sites in Schedule I
(bo), (bp),	2, 2A & 2B Myers Street & 405 – 411	Retain sites in Schedule I
(bq), (bt) &	Rocky Point Road, Sans Souci	
(bu)		
(bs)	293-295 Rocky Point Road, Sans	Retain sites in Schedule I
	Souci	
(bx) & (by)	42-44 Halstead Street, South	Retain sites in Schedule I
	Hurstville	

Schedule Reference	Address	Recommendation
(bz) & (ca)	3 & 5 Resthaven Road, South Hurstville	Delete sites from Schedule I
(cb)	8 & 10 Resthaven Road, South Hurstville	Retain sites in Schedule I
(cc) & (cd)	I-5 Rickard Road and 4-6 William Street, South Hurstville	Delete sites from Schedule I

# 2.5.5 Amendments to Schedule I, Clause I9

Clause 19 of Schedule I represented a conversion of Clause 22A(8) of KLEP 1998 which permitted development for the purposes of villas or townhouses (or both) or detached dual occupancy to be carried out, with consent, on an allotment of land zoned R2 - Low Density Residential with a minimum area of 1500m<sup>2</sup>. The provision also permits the subsequent subdivision of the land.

In converting across the requirements of Clause 22A(8) to the SILEP (Kogarah LEP 2012), Council identified those sites with an area of at least 1500m<sup>2</sup> with multi dwelling housing and dual occupancy (detached) as additional permitted uses.

A review of these sites has been undertaken and Table 6 below summarises the recommendations for each of these sites. A detailed discussion of each site is included at **Appendix 6**.

Address	Recommendation
(a) 46–48 Princes Highway, Beverley Park, being Lot 102, DP 880129	Retain in Schedule 1 - Development for the purposes of multi-dwelling housing is permitted with development consent, but only if the floor space ratio does not exceed 0.7:1
(b) 124 Princes Highway, Beverley Park, being Lot I, DP 814106	Retain in Schedule 1 - Development for the purposes of multi-dwelling housing is permitted with development consent, but only if the floor space ratio does not exceed 0.7:1
(c) 36 Bunyala Street, Blakehurst, being Lot 4, DP 516331	Remove site from Schedule I
(d) 16–24 Cheddar Street, Blakehurst, being Lot 150, DP 1110271	Remove site from Schedule I

# Table 7: Review of Schedule I, Clause I9

Address	Recommendation
(e) 26 Heath Road, Blakehurst, being Lot 45, DP 853686	Remove site from Schedule I
(f) 394 Princes Highway, Blakehurst, being Lot I, DP 703471	Remove site from Schedule I
(g) 408 Princes Highway, Blakehurst, being Lot D, DP 362178	Retain in Schedule 1 - Development for the purposes of multi-dwelling housing is permitted with development consent, but only if the floor space ratio does not exceed 0.7:1
(h) 699 Princes Highway, Blakehurst, being Lot 11, DP 617346,	Retain in Schedule I - Development for the purposes of multi-dwelling housing is permitted with development consent, but only if the floor space ratio does not exceed 0.7:1
(i) 200 West Street, Blakehurst, being Lot 1, Section 5, DP 7754,	Remove site from Schedule I
(j) 17 Planthurst Road, Carlton, being Lot 143, DP 2022	Retain in Schedule I - Development for the purposes of multi-dwelling housing is permitted with development consent, but only if the floor space ratio does not exceed 0.7:1
(k) 251 Princes Highway, Carlton, being Lot 202, DP 746731	Remove site from Schedule I
(I) 14 Gnarbo Avenue, Carss Park, being Lot 145A, DP 396249	Remove site from Schedule I
(m) 52 Gnarbo Avenue, Carss Park, being Lot 1164, DP 866621	Remove site from Schedule I
(n) 137 Terry Street, Connells Point, being Lot D, DP 16990	Retain in Schedule I - Development for the purposes of multi-dwelling housing is permitted with development consent, but only if the floor space ratio does not exceed 0.7:1

Address	Recommendation
(o) 5 Denman Street, Hurstville, being Lot 12, DP 236321,	Remove site from Schedule I
(p) 15 Greenbank Street, Hurstville, being Lot 16, DP 662877	Retain in Schedule I - Development for the purposes of multi-dwelling housing is permitted with development consent, but only if the floor space ratio does not exceed 0.7:1
(q) 27 Hurstville Road, Hurstville, being Lot 31, DP 666112,	Retain in Schedule 1 - Development for the purposes of multi-dwelling housing is permitted with development consent, but only if the floor space ratio does not exceed 0.7:1
(r) 62 English Street, Kogarah, being Lot I, DP 810707	Remove site from Schedule I
(s) II Hamer Street, Kogarah Bay, being Lot B, DP 340038,	Retain in Schedule 1 - Development for the purposes of multi-dwelling housing is permitted with development consent, but only if the floor space ratio does not exceed 0.7:1
(t) 40 Oatley Parade, Oatley, being Lot B, DP 363683,	Retain in Schedule I - Development for the purposes of multi-dwelling housing is permitted with development consent, but only if the floor space ratio does not exceed 0.7:1
(u) 44 Oatley Parade, Oatley, being Lot B, DP 381842,	Retain in Schedule I - Development for the purposes of multi-dwelling housing is permitted with development consent, but only if the floor space ratio does not exceed 0.7:1
(v) 54 Oatley Parade, Oatley, being Lot B, DP 382279	Retain in Schedule I - Development for the purposes of multi-dwelling housing is permitted with development consent, but only if the floor space ratio does not exceed 0.7:1
(w) 9 Belmont Avenue, Penshurst, being Lot 7, DP 11194	Retain in Schedule 1 - Development for the purposes of multi-dwelling housing is permitted with development consent, but only if the floor space ratio does not exceed 0.7:1
(x) 42 Dudley Street, Penshurst, being Lot 90, DP 5885,	Retain in Schedule 1 - Development for the purposes of multi-dwelling housing is permitted with development consent, but only if the floor space ratio does not exceed 0.7:1

Address	Recommendation
(y) 671 King Georges Road, Penshurst, being Lot 1, DP	Remove from Schedule I
312949	
(z) 721A and 721B King Georges Road, Penshurst,	Remove from Schedule I
(aa) 24 Penshurst Avenue, Penshurst, being Lot 2, DP 320644	Retain in Schedule 1 - Development for the purposes of multi-dwelling housing is permitted with development consent, but only if the floor space ratio does not exceed 0.7:1

# 2.5.6 Deletion of Clause 20, Schedule I

Clause 20 in Schedule 1 identifies those sites that permit development of detached dual occupancy development to be carried out, with consent, on corner allotments in the R2 – Low Density zone with a minimum lot size of 650sqm, as long as each allotment resulting from subdivision will have a frontage of at least 12m and each building will face a public street of minimum width 8m.

The provision also allows for the Torrens title or Strata title subdivision of the dual occupancy development subject to meeting the above requirements.

This clause represented the conversion of the previous Clause 22A(10) of Kogarah LEP 1998.

Council has reviewed the requirements relating to the minimum lot size for dual occupancy development. As part of the review Council is proposing to introduce a new clause into Kogarah LEP 2012 (Clause 4.1B - Minimum lots sizes for dual occupancy) which requires that dual occupancy (detached) will be permitted on allotments that have 2 road frontages and each dwelling must have frontage to a road.

As such, Clause 20 will be redundant and is proposed to be deleted.

#### 2.6 Amendments to Schedule 2 – Exempt Development

Schedule 2 – Exempt Development identifies those development types that at the time of preparing Kogarah LEP 2012 were not included in the State Environmental Planning Policy (Exempt and Complying Development Codes) 2008 (Codes SEPP). These included:

- Advertising structures and signs
- Display of goods and signs on footpaths
- Outdoor dining (associated with food and drink premises) on public footpaths
- Private markets, fairs and fetes.

Wide ranging amendments were introduced to the Codes SEPP on 22 February 2014. These amendments included additional Exempt and Complying provisions. The main change was the introduction of exempt provisions relating to Advertising structures and signs.

Under the Standard Instrument format, Schedule 2 of an LEP must not include or replicate the same development types that are covered by the Codes SEPP (PN 09-001).

The following provisions of Kogarah LEP 2012 Schedule 2 – Exempt Development are now superseded by the Codes SEPP:

- Advertising structures and signs have now been generally replaced with Division 2 Advertising and Signage Exempt Development Code; and
- Footpaths outdoor dining (associated with food and drink premises) has now been replaced with Subdivision 20A Footpaths—outdoor dining.

It is proposed to retain the following provisions relating to advertising and signage in Kogarah LEP 2012, as these signage types do not appear to be covered as exempt development under the SEPP:

- Advertising structures and signs Zone REI Public Recreation
- Advertising structure and signs inflatable promotional signs
- Advertising structures and signs newsagent placards

A copy of Schedule 2 – Exempt Development, as proposed to be amended is included at **Appendix 3 – Schedule 2 – Exempt Development**.

# 2.7 Amendment to Schedule 5 – Environmental Heritage

On 16 October 2013, Council received notification from the Heritage Council of NSW with respect to the removal of the Mortdale Railway Station and car shed from the State Heritage Register.

It is proposed to amend Schedule 5 to delete Item No. 1117 Mortdale Railway Station and car sheds, Mortdale being Lot 100, DP1141151.

The removal of this property is to align with a recent amendment made to the State Heritage Register (NSW Government Gazette No. 107). Council has been requested to remove the item from Schedule 5 by the Heritage Council of NSW.

Accordingly, it is recommended that Mortdale Railway Station and car shed, Mortdale being situated on the Illawarra Railway, between Coleborne Avenue, Ellen Subway and No.'s 195-235 Hurstville Road (Lot 100, DP 1141151) be deleted from Schedule 5 and the Heritage Map be amended accordingly.

### 2.8 Amendments to Kogarah LEP 2012 Map Series

The maps associated with the written instrument are proposed to be amended as follows:

#### 2.8.1 Amendments to existing maps

Map Series	Amendment
Land Zoning Map (LZN)	Series of maps to be amended to:
	<ul> <li>Delete Zone E4 – Environmental Living &amp; Zone RE2 – Private Recreation;</li> </ul>
	<ul> <li>Introduce Zone R4 – High Density, Zone B6 – Enterprise Corridor and Zone E2 – Environmental Conservation.</li> </ul>
	<ul> <li>Identify zoning changes as outlined in the body of the report.</li> </ul>
Lot Size Map (LSN)	Series of maps to be amended to reflect
	amendments to the minimum subdivision lot
	size requirements as outlined in the body of the report.
Land Reservation	The map is proposed to be amended to reflect
Acquisition Map (LRA)	the proposed changes to the strategic Open
	Space Link from Denman Street Reserve to
	Quarry Reserve. In this regard, the map is

#### Table 8: Amendments to Existing KLEP Map Series

Map Series	Amendment
	<ul> <li>proposed to be amended to:</li> <li>Delete Nos 56 and 58 Hillcrest Avenue; and</li> <li>Include part of No 3 Denman Street (Part AL: A DP 191431)</li> </ul>
Heritage Map (HER)	Delete Item No II 17, being Mortdale Railway Station and car sheds.
Acid Sulfate Soils Map (ASS)	No changes are proposed
Flood Planning Map (FLD)	No changes are proposed
Foreshore Building Line Map (FBL)	No changes are proposed
Kogarah Town Square Precinct Map (KTS)	This map related to the Advertising and Signage provisions in Schedule 2 – Exempt Development. These provisions are now redundant as they have been replaced by provisions in the Codes SEPP. As such the map is no longer required.

#### 2.8.2 Introduction of new maps

#### Table 9: New Maps

Map Series	Мар
Lot Size for Dual Occupancy Development Map (LSD)	Map will identify the minimum allotment size for dual occupancy development as outlined in the body of the report.
Height of Buildings Map (HOB)	Map will identify the height of buildings
Floor Space Ratio Map (FSR)	Map will identify the floor space ratio

#### 2.9 Release of Population and Dwelling Projections for NSW

In June 2014, the Department of Planning and Infrastructure (NSW State Government) published updated Population, Household and Dwelling Projections for NSW, with detailed breakdowns for each LGA. This information provides a detailed assessment on how our population is expected to change over the next 20 years. (Refer to: <u>http://www.planning.nsw.gov.au/en-</u>

us/deliveringhomes/populationandhouseholdprojections.aspx for detailed information)

The projections are based on assumptions by demographers that take into account recent and current trends for births, deaths and migration.

# 2.9.1 Population Projections

Table 10 below shows population projections for the Kogarah LGA from 2011 to 2031. Based on these projections the total population growth in the Kogarah LGA will be 17,450 people over the 20 years to 2031:

# Table 10: Population Projections – Kogarah (NSW State Government2014)

2011	2016	2021	2026	2031	Total Change	% Change (Total)	Annual Change (%)
58,900	62,950	66,850	71,500	76,350	17,450	29.6%	1.3%

### 2.9.2 Dwelling Projections

The NSW State Government has also formulated dwelling projections that show the number of dwellings which would be needed to provide private housing for all projected households. The projections assume that one household occupies one dwelling and an additional adjustment has been made to account for those dwellings that may be unoccupied.

It should be noted that the dwelling projections are not targets established under the Metropolitan Strategy, nor are they a projection of future dwelling construction

Table 11 below indicates the projected number of dwellings to house the projected population. It is estimated that 7,350 additional dwellings would be required to be constructed in Kogarah over the 20 year period. That equates to approximately 370 new dwellings per year (from 2011).

Year	2011	2016	2021	2026	2031	Total Dwellings
Dwellings	22,550	24,150 (+1600)	26,000 (+1,850)	27,900 (+1,900)	29,900 (+2000)	7,350

#### 2.10 Implementing the Kogarah 2031 Housing Strategy

The Kogarah 2031 Housing Strategy (the Strategy) has been prepared to identify additional housing opportunities across the Kogarah Local Government Area (LGA) because the NSW State Government requires that all councils accommodate a share of Sydney's future housing needs.

The Strategy has been prepared in response to the NSW State Government's Metropolitan Plan for Sydney and the Draft South Subregional Strategy – Planning to 2031 (NSW Department of Planning & Infrastructure).

The current draft Metropolitan Strategy (NSW State Government) sets a comprehensive strategic approach to ensure that the housing needs of Sydney will be delivered. The Strategy has set a target of at least 545,000 new dwellings across Sydney by 2031. This is a significant expansion on previous Metropolitan Strategies.

The draft Metropolitan Strategy also sets minimum housing targets for the subregions. Kogarah is still part of the South Subregion, along with Sutherland Shire, Hurstville, Rockdale and Canterbury.

The dwelling targets for the South Subregion are identified in the Table below<sup>1</sup>:

Subregion	2021 Minimum Housing Targets	2031 Minimum Housing Targets
South	22,000	42,000

Council's Housing Strategy also responds to the issues identified by the community in the Community Strategic Plan to ensure a suitable range of housing choice is available locally.

Kogarah 2031 Housing Strategy seeks to ensure a reasonable supply of new housing, suited to the needs of our current and future community's requirements is available over the period from 2015 to 2031, in line with the State Government's requirements in accordance with the draft *Metropolitan Strategy for Sydney 2031*.

Kogarah 2031 Housing Strategy seeks to provide housing that provides increased choice for our current and future residents. Through changes to the planning framework (zoning and development standards), opportunities are identified in appropriately located areas to achieve the draft Housing Strategy's five (5) key objectives, which are:

- 1. Housing across the City of Kogarah designed so that it provides choice, is affordable and is suited to the needs of our community.
- 2. Local centres within the City of Kogarah are distinctive and vibrant, providing opportunities for small businesses to flourish throughout the city.
- **3.** Kogarah City residents can get to where they need to go in a way that is accessible, safe and efficient.
- 4. Development in Kogarah maintains and enhances the character and amenity of our neighbourhoods, town centres and local centres.

<sup>&</sup>lt;sup>1</sup> Draft Metropolitan Strategy for Sydney to 2031 (March 2013) Extract of Table 3 Minimum housing targets by subregion (pg 30)

5. Comply with State Government requirements for housing targets throughout the Sydney Metropolitan Area.

#### 2.10.1 Proposed Rezonings - Kogarah 2031 Housing Strategy

It is proposed to amend Kogarah LEP 2012 by rezoning sites and including height and floor space ratio (FSR) as identified in the following table, consistent with the recommendations of the Kogarah 2031 Housing Strategy.

It should be noted that currently Kogarah LEP 2012 does not contain principal development standards relating to height and FSR. The table below indicates the current height and FSR controls which are currently contained in Council's Comprehensive DCP 2013 as a reference.

Detailed discussion relating to each of the proposed rezonings is included in the Kogarah 2031 Housing Strategy which is attached separately. The Kogarah 2031 Housing Strategy contains maps indicating relevant information, including the current zoning under Kogarah LEP 2012, proposed zoning, proposed height and proposed floor space ratio (FSR).

Table 12 below provides a summary of those sites proposed to be rezoned in accordance with the Kogarah 2031 Housing Strategy:

Sites Proposed to be Rezoned	Existing Height (DCP)	Existing FSR (DCP)	Proposed Height (LEP)	Proposed FSR (LEP)
Woids Avenue				
Allawah Precinct				
Rezone Nos 79-97 Noble	<b>9</b> m	0.55:1	I5m	1.5:1
Street and Nos 100 – 114				
Woids Avenue, Allawah from				
R2 – Low Density Residential				
to <u>R3 – Medium Density</u>				
Residential and increase height				
and FSR requirements.				
Rocky Point Road				
Beverley Park Precinct				
Rezone Nos 113 – 145 Rocky	<b>9</b> m	0.55:1	15m	1.5:1
Point Road and Nos 107-109				
Jubilee Avenue, Beverley Park				
from R2 – Low Density				
Residential to <u>R3 – Medium</u>				
Density Residential and				
increase height and FSR				

# Table 12: Proposed Rezonings: Kogarah 2031 Housing Strategy

Sites Proposed to be Rezoned	Existing Height (DCP)	Existing FSR (DCP)	Proposed Height (LEP)	Proposed FSR (LEP)
requirements.				
Blakehurst Centre Blakehurst Precinct				
Rezone Nos 308-316 Princes Highway, Carss Park from R2 – Low Density Residential to <u>R3 – Medium Density</u> <u>Residential</u> and increase height and FSR requirements.	9m	0.55:1	I2m	1:1
Rezone Nos 340 Princes Highway and No 2 Miowera Street, Carss Park from R2 – Low Density Residential to <u>R3</u> <u>– Medium Density Residential</u> and increase height and FSR requirements.	9m	0.55:1	I2m	1:1
Rezone Nos 36-40 Bunyala Street, Nos 390 – 394A Princes Highway and Nos 4- I2A Torrens Street, Blakehurst from R2 – Low Density Residential to <u>R3 –</u> <u>Medium Density Residential</u> and increase height and FSR requirements.	9m	0.55:1	15m	1.5:1
Rezone Nos 9-13 Phillip Street and Nos 969 – 973 King Georges Road, Blakehurst from R2 – Low Density Residential to <u>R3 – Medium</u> <u>Density Residential</u> and increase height and FSR requirements.	9m	0.55:1	15m	1.5:1
Rezone No 979 King Georges Road, Blakehurst from BI – Neighbourhood Centre to <u>B2</u> <u>– Local Centre and increase height and FSR requirements</u>	12.2m	N/A	21m	2.5:1

Sites Proposed to be Rezoned	Existing Height (DCP)	Existing FSR (DCP)	Proposed Height (LEP)	Proposed FSR (LEP)
Rezone Nos 591- 629 Princes Highway, Blakehurst from B1 – Neighbourhood Centre <u>to B2</u> <u>– Local Centre</u> and increase height and FSR requirements	12.2m	N/A	21m	2.5:1
Rezone Nos 637 – 659 Princes Highway, Blakehurst from BI – Neighbourhood Centre <u>to B2</u> <u>– Local Centre</u> and increase height and FSR requirements	12.2m	N/A	21m	2.5:1
Rezone Nos 2-8 Stuart Street, Nos 2-4 Vaughan Street and Nos 2-8 James Street, Blakehurst from R2 – Low Density Residential to <u>R3 –</u> <u>Medium Density Residential</u> and increase height and FSR requirements.	9m	0.55:1	I5m	1.5:1
Rezone Nos 1-5 James Street, Nos 6-16 Vaughan Street and Nos 1-7 Water Street, Blakehurst from R2 – Low Density Residential to <u>R3 –</u> <u>Medium Density Residential</u> and increase height and FSR requirements.	9m	0.55:1	15m	1.5:1
Blakehurst Waterfront Blakehurst Precinct				
Rezone Nos 424-436, Nos 448-454, Nos 468-474, Nos 723 – 741 Princes Highway, Blakehurst from E4 – Environmental Living <u>to R3 –</u> <u>Medium Density Residential</u> and increase height and FSR requirements.	9m	0.55:1	21m	2:1

Sites Proposed to be Rezoned	Existing Height (DCP)	Existing FSR (DCP)	Proposed Height (LEP)	Proposed FSR (LEP)
Terry Street Blakehurst Precinct				
Rezone No 32 Terry Street, Blakehurst from R3 – Medium Density Residential to <u>R2 –</u> <u>Low Density Residential</u> and include height and FSR requirements.	5m	0.7:1	8.5m	0:55:1
Rezone No 2A Faye Avenue, Blakehurst from R3 – Medium Density Residential to <u>R2 –</u> <u>Low Density Residential</u> and include height and FSR requirements.	9m	0.7:1	8.5m	0.55:1
Rezone Nos 2-10 Heath Road and Nos 14-20 Terry Street, Blakehurst from R3 – Medium Density Residential to <u>R2 –</u> <u>Low Density Residential</u> and include height and FSR requirements.	5m	0.7:1	8.5m	0.55:1
Rezone No 513 Princes Highway, Blakehurst from R2 – Low Density Residential to <u>R3</u> <u>– Medium Density Residential</u> and increase height and FSR requirements.	9m	0.55:1	15m	1.5:1
Andover Street Carlton Precinct	I	1	I	
Rezone Nos 27 – 43 Andover Street, Carlton from R2- Low Density Residential to <u>R3 –</u> <u>Medium Density Residential</u> and increase height and FSR requirements.	9m	0.55:1	15m	1.5:1

Sites Proposed to be Rezoned	Existing Height (DCP)	Existing FSR (DCP)	Proposed Height (LEP)	Proposed FSR (LEP)
Enterprise Corridor Carlton Precinct				
Rezone Nos 71-73 Jubilee Avenue and No 251 Princes Highway, Carlton from R2- Low Density Residential to <u>B6</u> <u>– Enterprise Corridor</u> and increase height and FSR requirements.	9m	0.55:1	21m	2:1
Rezone Nos 261-273 Princes Highway and No 1 Wheeler Street, Carlton from R2- Low Density Residential to <u>B6 –</u> <u>Enterprise Corridor</u> and increase height and FSR requirements.	9m	0.55:1	21m	2:1
Rezone Nos 275-277 Princes Highway, No 2 Wheeler Street and No 36 O'Meara Street, Carlton from R2- Low Density Residential to <u>B6 – Enterprise</u> <u>Corridor</u> and increase height and FSR requirements.	9m	0:551	21m	2:1
Rezone Nos 285-295 Princes Highway, Nos 31-33 O'Meara Street, and Nos 32-34 Westbourne Street, Carlton from R2- Low Density Residential to <u>B6 – Enterprise</u> <u>Corridor</u> and increase height and FSR requirements.	9m	0.55:1	21m	2:1
Rezone No 297 Princes Highway, Carlton from BI – Neighbourhood Centre to <u>B6</u> <u>– Enterprise Corridor</u> and increase height and FSR requirements.	12.2m	N/A	21m	2:1

Sites Proposed to be Rezoned	Existing Height (DCP)	Existing FSR (DCP)	Proposed Height (LEP)	Proposed FSR (LEP)
Jubilee Avenue Carlton Precinct				<u></u>
Rezone Nos 39-45 Jubilee Avenue from R2 – Low Density Residential to <u>B1 –</u> <u>Neighbourhood Centre</u> zone and include height and FSR requirements.	9m	0.55:1	9m	1:1
Princes Highway Centre Carlton Precinct				
Rezone No 305 – 311 Princes Highway, Carlton from B1 – Neighbourhood Centre to <u>B2</u> <u>– Local Centre</u> and increase height and FSR requirements.	12.2m	N/A	21m	2.5:1
Rezone No 313-323 Princes Highway, Carlton from R2 – Low Density Residential to <u>B2</u> <u>– Local Centre</u> and increase height and FSR requirements.	9m	0.55:1	21m	2.5:1
Rezone No 325-345 Princes Highway, Carlton from BI – Neighbourhood Centre to <u>B2</u> <u>– Local Centre</u> and increase height and FSR requirements.	12.2m	N/A	21m	2.5:1
Rezone Nos 351-367 Princes Highway and No 68A Park Road, Carlton from B1 – Neighbourhood Centre to <u>B2</u> <u>– Local Centre</u> and increase height and FSR requirements.	12.2m	N/A	21m	2.5:1
Rezone Nos 373 - 385 Princes Highway, Carlton from BI – Neighbourhood Centre to <u>B2</u> <u>– Local Centre</u> and increase height and FSR requirements.	12.2m	N/A	21m	2.5:1

Sites Proposed to be Rezoned	Existing Height (DCP)	Existing FSR (DCP)	Proposed Height (LEP)	Proposed FSR (LEP)
Rezone No 55 Park Road, Carlton from R2 – Low Density Residential to <u>B2 –</u> <u>Local Centre</u> and increase height and FSR requirements.	9m	0.55:1	21m	2.5:1
Rezone No 220 Princes Highway, Carlton from BI – Neighbourhood Centre to <u>B2</u> <u>– Local Centre</u> and increase height and FSR requirements.	12.2m	N/A	21m	2.5:1
Rezone Nos 59-61 Park Road, Carlton from R2 – Low Density Residential to <u>B2 –</u> <u>Local Centre</u> and increase height and FSR requirements.	9m	0.55:1	21m	2.5:1
Rezone Nos 1-21 Wyuna Street & Nos 2-6 Lacey Street, Carlton from R2 – Low Density Residential to <u>R3 –</u> <u>Medium Density Residential</u> and increase height and FSR requirements.	9m	0.55:1	9m-21m	2:1
Hurstville Centre Hurstville Precinct				
Rezone Nos 546-558 Railway Parade, Hurstville from R3 – Medium Density Residential to <u>R4 – High Density Residential</u> and increase height and FSR requirements.	12.2m	1:1	33m	4:1
Rezone Nos 87-89 Woniora Road, Nos I-7A Gallipoli Street, Nos 8 – 18 Alma Street and Nos 4-8 Maher Street, Hurstville from R2 – Low Density Residential to <u>R3 –</u> <u>Medium Density Residential</u> and increase height and FSR requirements.	9m	0.55:1	I5m	1.5:1

Sites Proposed to be Rezoned	Existing Height (DCP)	Existing FSR (DCP)	Proposed Height (LEP)	Proposed FSR (LEP)
76 Whitfield Parade Hurstville Grove Precinct				1
Rezone No 76 Whitfield Parade, Hurstville Grove from R3 – Medium Density Residential to <u>R2 – Low</u> <u>Density Residential</u> and include height and FSR requirements.	9m	0.7:1	8.5m	0.55:1
Kogarah North Kogarah Precinct	L	I	I	1
Rezone Nos 21 – 71 Gladstone street, Nos 24-38 Gladstone Street, Nos 59-69 Princes Highway, Nos 21-37 Princes Highway, Nos 1-11 Princes Highway, Nos 125-133 Harrow Road, Nos 2-22 Railway Parade North and Nos 2 – 14 Palmerston Street, Kogarah from R3 – Medium Density Residential to <u>R4 –</u> <u>High Density Residential</u> and increase height and FSR requirements	12m-14m	1.1m2/m	33m	4:1
Rezone Nos 57-97 Regent Street, Nos 38-85 Regent Street, Nos 2-24 Victoria Street, Nos 16-22A Gladstone Street, Nos 2-24 Stanley Street, Nos 2-24 Stanley Street, Nos 24B – 40 Victoria Street, Nos 24B – 40 Victoria Street, Nos 2-10 Victor Street, Nos 5-21 Palmerston Street, Nos 2-4 Gladstone Street and Nos 26-30 Railway Parade, Kogarah from R2 – Low Density Residential to <u>R4- High Density Residential</u> and increase height and FSR requirements	9m	0.55:1	33m	4:1

Sites Proposed to be Rezoned	Existing Height (DCP)	Existing FSR (DCP)	Proposed Height (LEP)	Proposed FSR (LEP)
Rezone Nos 41-45 Princes Highway, Kogarah from BI – Neighbourhood Centre to <u>B2</u> <u>– Local Centre</u> zone and increase height and FSR requirements.	24.5m	N/A	33m	4:1
Rezone Nos 13-19 Princes Highway, Kogarah from B1 – Neighbourhood Centre to <u>B2</u> <u>– Local Centre</u> zone and increase height and FSR requirements.	23m	N/A	33m	4:1
Kogarah South Kogarah Precinct				
Rezone Nos 1-5 Blake Street, Kogarah (Kogarah RSL Land) from R3 – Medium Density Residential <u>to B4 – Mixed Use</u> zone and increase height and FSR requirements.	I2m	1:1	<b>39</b> m	4:1
Rezone Nos 13-57 Ocean Street, Kogarah from R3 – Medium Density Residential to <u>R2 – Low Density Residential</u> (area is within the Kogarah South Heritage Conservation Area) and include height and FSR requirements.	9m	0.55:1	8.5m	0.55:1
Princes Highway Kogarah Precinct				
Rezone Nos 209-225 Princes Highway from R2 – Low Density Residential to <u>R3 –</u> <u>Medium Density Residential</u> and include height and FSR requirements.	9m	0.55:1	I5m	1.5:1

Sites Proposed to be Rezoned	Existing Height (DCP)	Existing FSR (DCP)	Proposed Height (LEP)	Proposed FSR (LEP)
Rezone No 243 Princes Highway from R2 – Low Density Residential to <u>R3 –</u> <u>Medium Density Residential</u> and include height and FSR requirements.	9m	0.55:1	15m	1.5:1
Lacey Street Kogarah Bay Precinct				
Rezone Nos 76-78 Harslett Crescent and Nos 48C – 50 Lacey Street from R3 – Medium Density Residential <u>to</u> <u>R2 – Low Density Residential</u> and include height and FSR requirements.	5m	0.7:1	8.5m	0.55:1
Oatley Centre Oatley Precinct				
Rezone Nos 63 – 65 Railway Lands, Oatley from SP2 – Rail Infrastructure Facilities to <u>B2 –</u> <u>Local Centre</u> and include height and FSR requirements.	N/A	N/A	I2m	2.5:1
Rezone Nos 77 Railway Lands, Oatley from SP2 – Rail Infrastructure Facilities to <u>R2 –</u> <u>Low Density Residential</u> and include height and FSR requirements.	N/A	N/A	8.5m	0.55:1
Rezone No 11A Letitia Street from R2 – Low Density Residential to <u>B2 – Local</u> <u>Centre</u> and include height and FSR requirements consistent with the remainder of the Oatley	I2m	1:1	I2m	2.5:1
Rezone Nos 11-15 Wonoona Parade East, Oatley from R2 – Low Density Residential to <u>R3-</u> <u>Medium Density Residential</u> and increase height and FSR requirements.	9m	0.55:1	9m	0.7:1

Sites Proposed to be Rezoned	Existing Height (DCP)	Existing FSR (DCP)	Proposed Height (LEP)	Proposed FSR (LEP)
Rezone Nos 2 – 28 Rosa Street, Nos 38 – 40 Frederick Street, Nos I – 27 Ada Street and Nos I2-16 Wonoona Parade East, Oatley from R2 – Low Density Residential to <u>R3</u> <u>– Medium Density Residential</u> and increase height and FSR requirements.	9m	0.55:1	9m	0.7:1
Rezone Nos 30 - 62 Rosa Street, Nos 25 – 31 Neville Street, Nos 27A – 59 Ada Street and Nos 23-29 Frederick Street Oatley from R2 – Low Density Residential to <u>R3 – Medium Density</u> <u>Residential</u> and increase height and FSR requirements.	9m	0.55:1	9m	0.7:1
Ramsgate Centre Ramsgate Precinct				
Rezone No 2 Dalkeith Street from R3 – Medium Density Residential to <u>B2 – Local</u> <u>Centre</u> and increase height and FSR requirements consistent with the B2 – Local Centre requirements for Ramsgate Centre.	15m	2.5:1	21m	2.5:1
Rocky Point Road Sans Souci Precinct				
Rezone No 505 Rocky Point Road, Sans Souci from E4 – Environmental Living zone to <u>B1 – Neighbourhood Centre</u> zone (consistent with adjoining zone), and include height and FSR requirements.	9m	0.55:1	15m	2:1

Sites Proposed to be Rezoned	Existing Height (DCP)	Existing FSR (DCP)	Proposed Height (LEP)	Proposed FSR (LEP)
Rezone Nos 495 – 503 Rocky Point Road, Sans Souci and No 10 Wellington Street, Sans Souci from E4 – Environmental Living to <u>R3 – Medium Density</u> <u>Residential</u> and increase height and FSR requirements.	9m	0.55:1	15m	1.5:1
Rezone Nos 475 – 479 Rocky Point Road and No 2 Nelson Street, Sans Souci from R2 – Low Density Residential to <u>R3</u> <u>– Medium Density Residential</u> and include height and FSR requirements.	9m	0.55:1	9m	0.7:1
Rezone Nos 455 – 467 Rocky Point Road, Sans Souci from R2 – Low Density Residential to <u>R3 – Medium Density</u> <u>Residential</u> and include height and FSR requirements.	9m	0.55:1	9m	0.7:1
Rezone No 56 and the front portion of Nos 52 – 54 The Boulevarde, Sans Souci from R2 – Low Density Residential to <u>R3 – Medium Density</u> <u>Residential</u> and include height and FSR requirements.	9m	0.55:1	9m	0.7:1
Rezone the rear portion of No 50 The Boulevarde, Sans Souci from R3 – Medium Density Residential to <u>R2 – Low</u> <u>Density Residential</u> and include height and FSR requirements.	9m	0.7:1	8.5m	0.55:1
Rezone No I Plimsoll Street, Sans Souci from R3 – Medium Density Residential to <u>R2 –</u> <u>Low Density Residential</u> and include height and FSR requirements.	9m	0.7:1	8.5m	0.55:1

Sites Proposed to be Rezoned	Existing Height (DCP)	Existing FSR (DCP)	Proposed Height (LEP)	Proposed FSR (LEP)
South Hurstville Centre South Hurstville Precinct				
Rezone Nos 16-20 Hurstville Road, South Hurstville from R3 – Medium Density Residential to <u>R2 – Low</u> <u>Density Residential</u> and include height and FSR requirements.	5m	0.7:1	8.5m	0.55:1
Rezone Nos 1-5 William Street, South Hurstville from R2 – Low Density to <u>R3 –</u> <u>Medium Density Residential</u> and increase height and FSR requirements.	9m	0.55:1	9m	0.7:1
Rezone Nos 4-6 William Street and Nos 1-5 Rickard Road, South Hurstville from R2 – Low Density Residential to <u>R3 – Medium Density</u> <u>Residential</u> and increase height and FSR requirements.	9m	0.55:1	9m	0.7:1
Rezone No 31 Joffre Street and No 32 Culwulla Street, South Hurstville from R2 – Low Density Residential to <u>R3</u> – <u>Medium Density Residential</u> and increase height and FSR requirements.	9m	0.55:1	21m	2:1
Rezone No 51-55 Connells Point Road, South Hurstville from R3 – Medium Density Residential <u>to B2 – Local</u> <u>Centre</u> and increase height and FSR requirements.	12.2m	1:1	21m	2.5:1
Rezone Nos 4-6 Allen Street, South Hurstville from R3 – Medium Density Residential to <u>B2 – Local Centre</u> and increase height and FSR requirements.	9m	1.3m2/m2	21m	2.5:1

Sites Proposed to be Rezoned	Existing Height (DCP)	Existing FSR (DCP)	Proposed Height (LEP)	Proposed FSR (LEP)
Rezone No 2 Rickard Road, South Hurstville from R2 – Low Density Residential to <u>R3</u> <u>– Medium Density Residential</u> and include height and FSR requirements.	9m	0.55:1	9m	0.7:1
Rezone Nos 16A-18A Rickard Road, South Hurstville from R2 – Low Density Residential to <u>R3 – Medium Density</u> <u>Residential</u> and include height and FSR requirements.	9m	0.55:1	9m	0.7:1
Rezone No I Greenacre Road, South Hurstville from R2 – Low Density Residential to <u>R3</u> – <u>Medium Density Residential</u> and include height and FSR requirements.	9m	0.55:1	9m	0.7:1
Rezone Nos 36-40 Greenacre Road, South Hurstville from R2 –Low Density Residential to <u>R3 Medium Density</u> <u>Residential</u> and include height and FSR requirements.	9m	0.55:1	9m	0.7:1
Rezone Nos 91-99 Connells Point Road, South Hurstville from R2 – Low Density Residential to <u>R3 Medium</u> <u>Density Residential</u> and include height and FSR requirements.	9m	0.55:1	9m	0.7:1
Rezone Nos 35-41 Grosvenor Road, South Hurstville from R2 – Low Density Residential to <u>R3 – Medium Density</u> <u>Residential</u> and include height and FSR requirements.	9m	0.55:1	15m	1.5:1

Sites Proposed to be Rezoned	Existing Height (DCP)	Existing FSR (DCP)	Proposed Height (LEP)	Proposed FSR (LEP)
Rezone Nos 76-86 Connells Point Road, Nos I-21 The Mall, Nos 55-55A Tavistock Road, and Nos 2-14 The Esplanade, South Hurstville from R2 – Low Density Residential to <u>R3 – Medium</u> <u>Density Residential</u> and include height and FSR requirements.	9m	0.55:1	l2m	1:1
Rezone Nos 92-94 Connells Point Road, South Hurstville from R3 – Medium Density Residential to <u>R2 – Low</u> <u>Density Residential</u> and include height and FSR requirements.	5m – 9m	0.7:1	8.5m	0.55:1
Rezone Nos 96-100 Connells Point Road, South Hurstville from R3 – Medium Density Residential to <u>R2 – Low</u> <u>Density Residential</u> and include height and FSR requirements.	5m – 9m	0.7:1	8.5m	0.55:1
Rezone Nos 4-6 Resthaven Road, South Hurstville from R3 – Medium Density Residential to <u>R2 – Low</u> <u>Density Residential</u> and include height and FSR requirements.	5m – 9m	0.7:1	8.5m	0.55:1
Rezone Nos 104-106 Connells Point Road, South Hurstville from R3 – Medium Density Residential to <u>R2 – Low</u> <u>Density Residential</u> and include height and FSR requirements.	5m – 9m	0.7:1	8.5m	0.55:1
Rezone Nos 10-16 The Mall and No 53 Tavistock Road, South Hurstville from R2 - Low Density Residential to <u>R3</u> <u>– Medium Density Residential</u> and include height and FSR requirements.	9m	0.55:1	12m	1:1

Sites Proposed to be Rezoned	Existing Height (DCP)	Existing FSR (DCP)	Proposed Height (LEP)	Proposed FSR (LEP)
Rezone No 863 King Georges Road, South Hurstville from R2 - Low Density Residential to <u>R3 – Medium Density</u> <u>Residential</u> and include height and FSR requirements.	9m	0.55:1	9m	0.7:1
Rezone No 875A – 875C King Georges Road, South Hurstville from R2 - Low Density Residential to <u>R3 –</u> <u>Medium Density Residential</u> and include height and FSR requirements.	9m	0.55:1	9m	0.7:1
Rezone No 12-16 Resthaven Road, South Hurstville from R3 – Medium Density Residential to <u>R2 – Low</u> <u>Density Residential</u> and include height and FSR requirements.	5m – 9m	0.7:1	8.5m	0.55:1
Rezone No 7 Resthaven Road and No 12 The Appian Way, South Hurstville from R3 – Medium Density Residential to <u>R2 – Low Density Residential</u> and include height and FSR requirements.	5m – 9m	0.7:1	8.5m	0.55:1
Rezone No 48 Greenacre Street and No 99 Connells Point Road, South Hurstville from R2 – Low Density Residential to R3 – Medium Density Residential and include height and FSR requirements.	9m	0.55:1	9m	0.7:1
Rezone Nos 47-47E Terry St, Blakehurst from R2 - Low Density Residential to <u>R3 –</u> <u>Medium Density Residential</u> and include height and FSR requirements.	9m	0.55:1	9m	0.7:1

Sites Proposed to be Rezoned	Existing Height (DCP)	Existing FSR (DCP)	Proposed Height (LEP)	Proposed FSR (LEP)
Rezone No 57 Terry St, Blakehurst from R3 – Medium Density Residential to <u>R2 –</u> <u>Low Density Residential</u> and include height and FSR requirements.	5m – 9m	0.7:1	8.5m	0.55:1
Rezone No 69 Terry St, Blakehurst from R3 – Medium Density Residential to <u>R2 –</u> <u>Low Density Residential</u> and include height and FSR requirements.	5m – 9m	0.7:1	8.5m	0.55:1
Rezone No 228 Woniora Road, South Hurstville from R3 – Medium Density Residential to <u>R2 – Low</u> <u>Density Residential</u> and include height and FSR requirements	9m	0.7:1	8.5m	0.55:1
Rezone No 32 Terry Street, Blakehurst from R3 – Medium Density Residential to R2 – Low Density Residential and include height and FSR requirements.	5m – 9m	0.7:1	8.5m	0:55:1

# 2.10.2 Review of FSR and Heights in Commercial Centres – Kogarah 2031 Housing Strategy

# 2.10.2.1 Review of B4 – Mixed Use Zone

Significant redevelopment has been undertaken in the Kogarah and Hurstville Town Centres over the last 10-15 years. The majority of larger sites zoned B4 – Mixed Use have been developed to their maximum capacity, however there are still a number of sites that have not been redeveloped to their maximum potential.

A review of the development standards (height and density) in the Kogarah Town Centre and Hurstville Town Centre has been undertaken to ensure that there are opportunities for redevelopment of these remaining sites, close to the major employment generators. Redevelopment of these sites will also provide an opportunity for housing that is more affordable than other suburbs within the LGA. Table 13 below provides an overview of the height and FSR requirements for areas within the B4 - Mixed Use zone:

Centre	Existing Height (DCP)	Existing FSR (DCP)	Proposed Height (LEP)	Proposed FSR (LEP)
Kogarah Town Centre Area zoned B4 – Mixed U	se			
Kogarah Town Centre - Core Centre	6m-26m	1.6:1 – 4:1	39m	4.5:1
Properties fronting Railway Parade and Regent Street	10m-12m	1.6:1 – 2:1	9-15m	2.5:1
Railway Parade South (between Gray Street & English Street)	15m – 17m	1.8:1-3:1	39m	4:1
Site bounded by Princes Highway, Gray Avenue & Rocky Point Road	15m	2:1	21m	2:1
Hurstville Town Centre Area zoned B4 – Mixed Use				
Hurstville Town Centre	Up to 27m on specific sites	Variable depending on the site	39m	4.5:1

#### Table 13: Height and FSR in the B4 – Mixed Use zones

# 2.10.2.2 Review of BI – Neighbourhood Centre zone and B2 – Local Centre zone

A review of land in existing commercial centres has been undertaken to identify opportunities for increases in dwelling density and heights. The draft South Subregional Strategy identifies that increasing residential densities within the walking radius of smaller local centres can make these places more vibrant and provide much needed housing choice for the ageing and changing population.

A review of the development controls in existing commercial centres has identified that in the majority of centres the current controls are not economically viable, which has resulted in limited redevelopment in these centres- thus limited housing opportunities have been provided. In some centres, it is also proposed that the zone be changed in order to better reflect the future role of the centre.

The proposed changes aim to encourage redevelopment of sites in existing commercial centres, through the provision of shop-top housing and smaller, more affordable residential dwellings.

Table 14 below provides an overview of the height and FSR requirements for areas within the BI - Neighbourhood Centre and B2 - Local Centre zone:

Centre	Evicting	Existing	Bronocod	Proposed	
Centre	Existing Height (DCP)	Existing FSR (DCP)	Proposed Height (LEP)	FSR (LEP)	
Allawah Commercial Centre	2				
Area zoned B2 – Local Cent	re				
Nos 440 – 462 Railway Parade	<b>9</b> m	1.75:1	21m	2.5:1	
and Nos 2-2A Lancelot Street,					
Allawah					
Beverley Park					
Area zoned BI – Neighbourł	nood Centre	е			
No 33-55 Rocky Point Road,	12.2m	N/A	I5m	2:1	
Beverley Park					
Andover Street – Carlton Pr					
Area zoned BI – Neighbourhood Centre					
Nos 45-55 Andover Street,	10m	N/A	I5m	2:1	
Carlton					
Railway Parade - Carlton Pro					
Area zoned B2 – Local Cent					
Nos 280 – 310 Railway Parade	<b>9</b> m	1.75:1	21m	2.5:1	
& Nos 2-10 Jubilee Avenue,					
Carlton					
	•		21		
Nos 314 – 338 Railway Parade,	<b>9</b> m	1.75:1	21m	2.5:1	
Carlton					
Nee 240 254 Beilyer	<b>9</b> m	1.75:1	21m	2.5:1	
Nos 340-356 Railway Parade and Nos 2-4 Garfield	<sup>7</sup> m	1.75:1	ZIM	2.5.1	
Street, Carlton					
Street, Cariton					
Carss Park Centre – Carss P	ark Procinc	· <b>+</b>			
Area zoned BI – Neighbourt					
Nos 292 – 294 Princes	12.2m	N/A	I2m	1.8:1	
Highway, Nos 2-16 Carwar	12.2111		1 2111	1.0.1	
Avenue and Nos I-II Carwar					
Avenue, Carss Park					
	1	1	1		

# Table 14: Height and FSR for the B1 and B2 zones

Centre	Existing Height (DCP)	Existing FSR (DCP)	Proposed Height (LEP)	Proposed FSR (LEP)	
Waitara Parade - Hurstville	Grove Prec	inct	,		
Area zoned BI – Neighbourk		r			
No 30 Jellicoe Street, No 31	<b>9</b> m	1:1	9m	1:1	
Seymour Street and No 18 Waitara Parade, Hurstville					
Grove					
Kogarah South – Kogarah Pr	ecinct				
Areas zoned BI – Neighbour		re			
Nos 28 – 36 Princes Highway,	12.2m	N/A	I5m	2:1	
Kogarah					
Kyle Bay Centre – Kyle Bay Precinct Area zoned BI – Neighbourhood Centre					
25 Kyle Parade, Kyle Parade	9m	N/A	9m	1.3:1	
Mortdale Centre – Mortdale Precinct Area zoned B2 – Local Centre					
Nos 80 Railway Lands, I	<b>9</b> m	1:1	21m	2.5:1	
Subway Road and Nos 85-105					
Railway Parade Mortdale					
Oatley Centre – Oatley Prec Area zoned B2 – Local Centr		I			
Nos 8-22 Oatley Avenue, Nos	12.2m	N/A	l2m	2.5:1	
4-30 Frederick St and Nos13-					
15 Letitia St, Oatley					
Nos 3-19 Frederick Street Nos	12.2m	N/A	I2m	2.5:1	
26-34 Oatley Avenue, and No					
23 Letitia Street, Oatley					
Nos 16-18 Letitia Street and	12.2m	N/A	I2m	2.5:1	
No 32 Frederick Street, Oatley				2.3.1	
Nos 20-26 Letitia Street,	12.2m	N/A	I2m	2.5:1	
Oatley					
Oatley Centre – Oatley Prec Area zoned BI – Neighbourh		e			
No 200 Hurstville Road, Oatley	N/A	N/A	I2m	1.5:1	
Hillcrest Avenue – Penshurst Precinct Area zoned BI – Neighbourhood Centre					
Nos 79 – 83A Hillcrest Avenue,	<b>9</b> m	N/A	<b>9</b> m	1.8:1	
Penshurst					

Centre	Existing Height (DCP)	Existing FSR (DCP)	Proposed Height (LEP)	Proposed FSR (LEP)			
Penshurst Centre – Penshurst Precinct							
Area zoned B2- Local Centre							
Nos I-25 The Strand, Nos 2-26	12.2m	N/A	21m	2.5:1			
The Strand and Nos 1-3							
Laycock Road, Penshurst							
Ramsgate Commercial Centre							
Area zoned B2 – Local Centr	-						
Ramsgate Centre	15m-18m	2:1	21m	2.5:1			
Rocky Point Road - Sans Sou	ci Precinct						
Area zoned BI – Neighbourh	ood Centre	e					
No 8 Water Street and No 507	15m	N/A	15m	2:1			
Rocky Point Road, Sans Souci							
Sans Souci Centre - Sans Souci Precinct							
Area zoned BI – Neighbourh			–				
Nos 331-333 Rocky Point Road	12.2m	N/A	15m	2:1			
and No IA Newcombe Street,							
Sans Souci							
Nos 335 – 363 Rocky Point	12.2m	N/A	15m	2:1			
Road, Sans Souci							
Nos 341-347 Rocky Point	12.2m	N/A	8.5m	0.55:1			
Road, Sans Souci (rear portion							
of SP6966 and Lot 41,							
DP703108							
Nos 365 – 381 Rocky Point	12.2m	N/A	I5m	2:1			
Road, Sans Souci							
South Hurstville Centre – So	uth Hurstv	ille Precin	ct				
Area zoned B2 – Local Centr	e						
Nos 797-789 King Georges	<b>9</b> m	1:1	I2m	1:1			
Road, South Hurstville							
Nos. 799-801 King Georges	<b>9</b> m	1:1	2Im	2.5:1			
Road, No 18 Greenacre Road,							
Nos 59-65 Connells Point							
Road, South Hurstville							
Nos. 803-835 King Georges	<b>9</b> m	1:1	21m	2.5:1			
Road, 33A Grosvenor Road,							
66-68 Connells Point Road and							
2-4 The Mall, South Hurstville							

Centre	Existing Height (DCP)	Existing FSR (DCP)	Proposed Height (LEP)	Proposed FSR (LEP)
No 57 Connells Point Road and No 838 King Georges Road, South Hurstville	9m	1:1	21m	2.5:1
Nos 42-58 Connells Point Road, 840A-848 King Georges Road and 48-50 Allen Street, South Hurstville	9m	1:1	21m	2.5:1
No I Allen Street, No 850-864 King Georges Road, South Hurstville	9m	1:1	21m	2.5:1
Nos 1-13 Connells Point Road, South Hurstville	9m	1:1	I2m	2:1

# 2.10.3 Review of FSR and Heights in the R3 – Medium Density Residential zone – Kogarah 2031 Housing Strategy

A review of land in existing R3 – Medium Density zones has been undertaken to identify opportunities for increases in dwelling density and heights.

The proposed changes aim to encourage redevelopment of remaining sites in this zone and also to encourage the redevelopment of older sites to newer, modern and accessible apartment buildings, with lift access.

Table 15 below provides an overview of the height and FSR requirements for those sites zoned  $R_3$  – Medium Density Residential that have not been identified in the Table above:

Centre	Existing	Existing	Proposed	Proposed			
	Height	FSR (DCP)	Height	FSR			
	(DCP)		(LEP)	(LEP)			
Railway Parade – Allawah Precinct Allawah							
Land currently zoned R3 –	I 2m –	N/A	15m – 21m	1.5:1 – 2:1			
Medium Density Residential	l4m						
bounded by Andover		Density					
Street, Railway Parade,		requirements					
Bellevue Parade, Woids Avenue, Meade Street,		equate to 0.9:1.					
Norman Street and Balfour		0.7.1.					
Street, Allawah							
Blakehurst Centre – Blakehurst Precinct							
Blakehurst Nos 318-338 Princes	<b>9</b> m	N/A	I2m	1:1			
Highway, Blakehurst	2111		12111	1.1			
rightway, Diakenuise		Density					
		requirements					
		equate to					
		0.48:1					
Princes Highway Centre -	- Carlton P	recinct					
Carlton							
Nos 399-417 Princes	10m	N/A	12m-15m	1:1 – 1.5:1			
Highway, 21 Plant Street, 22 Paris Street, Carlton		Density					
		requirements					
		equate to					
		0.77:1					
Nos 192-216 Princes	9m	N/A	9m -21m	2:1			
Highway, 68-72 Park Road,	7111		7111 <b>-</b> 2 1 M	۷.۱			
I-3 John Street and I-5		Density					
Lacey Street, Carlton		requirements					
		equate to					
		0.48:1					
Nos 166-190 Princes	9m-12m	N/A	<b>9</b> m – 21 m	2:1			
Highway, Carlton							
		Density					
		requirements					
		equate to					
		0.77:1					

# Table 15: Review of FSR and Heights in the R3 Zone

Centre	Existing Height	Existing FSR (DCP)	Proposed Height	Proposed FSR
	(DCP)		(LEP)	(LEP)
Railway Parade – Carlton Carlton	Precinct			
Land currently zoned R3 –	I2m –	N/A	15m – 21m	1.5:1 – 2:1
Medium Density Residential	l4m			
bounded by English Street,		Density		
Neilsen Avenue, Andover		requirements		
Street and Railway Parade,		equate to		
Hurstville		0.9:1.		
Carss Park Centre – Cars	s Park Prec	 cinct		
Carss Park				
Nos 463 – 467 Princes	<b>9</b> m	N/A	I2m	0.7:1
Highway and 10 Dwyer				
Street, Carss Park		Density		
		requirements		
		equate to		
		0.48:1		
Hurstville Centre – Hurst Hurstville				
Land zoned R3 – Medium	2 – 7	0.8:1 – 1.7:1	15m – 21m	1.5:1 – 2:1
Density Residential	storeys			
bounded by Bellevue				
Parade, First Avenue, Cole				
Street, Woniora Road,				
Alma Street and Railway				
Parade				
Kogarah South – Kogarah	Precinct			<u> </u>
Kogarah				
No.'s I-II Gray Street, No.	I2m	1:1	21m	2:1
I Queens Avenue and No.				
2-6 Ocean Street, Kogarah				
_				
No.'s IA-II Ocean Street,	I2m	1:1	21m	2:1
Nos 3-7 Queens Avenue				
and No.'s 2-8A Bowns				
Road, Kogarah				
No.'s I-9 Bowns Road,	I2m	1:1	21m	2:1
No.'s 3-9 Bellevue St and				
No.'s 2-6 Blake St, Kogarah				
No.'s 7-11 Blake Street,	12m	1:1	21m	2:1
No.'s 15-23 Bellevue St and	12111	1.1	21111	2.1
No.'s 14-22 English Street,				
Kogarah				
Om				
l	I	l	1	1

Centre	Existing	Existing	Proposed	Proposed
	Height (DCP)	FSR (DCP)	Height (LEP)	FSR (LEP)
No.'s 13-39 Gray Street,	I5m	N/A	21m	2:1
Kogarah				
No.'s 43-69 Gray Street, Kogarah	15m	N/A	15m	1.5:1
No.'s 4-6 Queens Avenue and No.'s 12-60 Ocean Street, Kogarah	I5m	N/A	9m-15m	1.2:1
No.'s I-15 Chapel St, No.'s 2-10 Short Street and No.'s 42-48 Gray Street, Kogarah	I2m	1.3:1	15m	1.5:1
No.'s 50 – 56 Chapel Street and No.'s 161-179 Princes Highway and No.'s 58-60 Gray Street, Kogarah	12m-15m	1.3:1 – 2:1	21m	2:1
No. 71 Gray Street, No.'s 183-189 Princes Highway, Kogarah	I2m	1:1	21m	2:1
Princes Highway – Kogara Kogarah	h Precinct	1	I	<u></u>
Nos 227-241 Princes Highway, Kogarah	15m	1.5:1	15m	1.5:1
Oatley Centre – Oatley P Oatley	recinct	L		
Land zoned R3 – Medium	9m-12m	N/A	12m	1:1
Density Residential	, <b>2</b>			
bounded by Hurstville Road,		Density		
Rosa Street, Neville Street		requirements		
and Oatley Avenue, Oatley.		equate to 0.77:1 - 0.9:1.		
Ramsgate Centre – Ramsgate Precinct Ramsgate				
No.'s 2-8 Targo Road and Nos 66-68 Ramsgate Road, Ramsgate	9m	0.8:1	15m	1.5:1

Centre No.'s 4-10 Dalkeith Street, Ramsgate	Existing Height (DCP) 9m	Existing FSR (DCP) 0.8:1	Proposed Height (LEP) 15m	Proposed FSR (LEP) 1.5:1
No. 2A Torwood Street and No.'s 259-271 Rocky Point Road, Ramsgate	12m	1:1	15m	1.5:1
Rocky Point Road - Sans S Sans Souci	Souci Precii	nct	I	1
No.'s 431A-451 Rocky Point Road, Sans Souci	9m	N/A	9m	0.7:1
South Hurstville Centre – South Hurstville	South Hur	stville Precino	t	
Land zoned R3 – Medium Density Residential bounded by Woniora Road, Joffre Street, King Georges Road, Blakesley Road and Kairawa Street, South Hurstville	5m – 12m	N/A Density requirements equate to 0.48:1 - 0.9:1	9m – 21m	0.7:1 – 2:1
Land zoned R3 – Medium Density Residential on the western side of King Georges Road, bounded generally by Terry Street, The Mall, Tavistock Road, The Esplanade, Greenacre Road and Hurstville Road, South Hurstville	5m – 12m	N/A Density requirements equate to 0.48:1 - 0.9:1	9-15m	0.7:1 – 1.5:1

#### 2.10.4 Providing increased opportunities for dual occupancy development

The future ability of our community to age-in-place will depend on the availability of alternative housing types across the LGA and policies to support alternative housing types would allow older residents to redevelop their land to provide a more suitable form of accommodation, whilst not being financially prohibitive.

The proposed changes will open up opportunities for a wider range of dual occupancy development across the LGA, including development for dual occupancy on large blocks on the waterfront.

The proposed provisions will permit attached dual occupancy development on lots zoned R2 – Low Density Residential and R3 – Medium Density Residential with an area 650sqm or greater, with the exception of those properties in the foreshore areas and heritage conservation areas, where the minimum lot size requirement is 1000sqm.

# A copy of the Minimum Lot Sizes for Dual Occupancy Development Map is included at **Annexure 6**.

For the majority of sites, attached dual occupancy development will be permitted. Council will also permit detached dual occupancy development on sites that have frontage to two streets. The permitted floor space ratio and building height controls will be the same as allowed for single dwellings.

Subdivision of the dwellings will also be permissible. This allows landowners to realise the capital expenditure involved in developing a dual occupancy. This is particularly desirable for older residents who, by subdividing and building a dual occupancy can partially realise the capital tied up in the family home.

### 2.10.5 Introduction of Local Provision relating to Seniors Housing

In Kogarah, housing designated for seniors is constructed under State Environment Planning Policy – Housing for Seniors and People with a Disability (SEPP HSPD). The SEPP HSPD provides for a range of housing types including self contained dwellings<sup>2</sup>

The current provisions of the SEPP HSPD require that housing for seniors, including self contained dwellings, meet certain locational requirements – these requirements generally preclude large development sites in and around the foreshore and waterfront areas.

As a result opportunities for older people who choose to move from their own large home in the foreshore or waterfront areas to smaller appropriately constructed homes are limited, and residents are forced to move out of the LGA to other LGAs.

Population data indicates that:

- Our population is ageing (14.5% of Kogarah City's residents are aged 65+ years) and we have a greater proportion of older residents as compared to Greater Sydney (2.4% of Kogarah City's residents are aged 85+ as compared to Greater Sydney (1.8%))
- Almost half of Kogarah's households are 1 or 2 person households (49.3%).

<sup>&</sup>lt;sup>2</sup> Under the SEPP HSPD a **self-contained dwelling** is a dwelling or part of a building (other than a hostel), whether attached to another dwelling or not, housing seniors or people with a disability, where private facilities for significant cooking, sleeping and washing are included in the dwelling or part of the building, but where clothes washing facilities or other facilities for use in connection with the dwelling or part of the building may be provided on a shared basis.

- Kogarah's existing housing stock consists predominantly of separate houses (55.7%), as compared to medium (16.1%) and high density housing (27.6%)
- 38.2% of households within Kogarah City with a mortgage were making high loan repayments of \$2,600 or more per month
- II.9% of Kogarah City's households (2011) were experiencing housing stress compared to 11.5% in Greater Sydney.

Council is seeking to include a local provision into Kogarah LEP 2012 to encourage seniors housing in the form of self-contained dwellings so as to increase the supply and diversity of housing that meet the needs of seniors in the R2 – Low Density Residential zone.

It is proposed that self-contained dwellings, as defined under the SEPP HSPD will be permitted in Zone R2 – Low Density Residential where a development meets the following requirements:

- (a) Site size: The size of the site must be at least  $1000m^2$
- (b) **Height:** The height of all buildings in the proposed development must be 8.5 metres or less
- (c) **Density and scale:** The density and scale of the buildings when expressed as a floor space ratio is 0.5:1 or less
- (d) **Parking:** A minimum of I car space is to be provided for each dwelling.

The draft clause, as proposed to be incorporated into Kogarah LEP 2012 is outlined below:

#### 6.8 Seniors housing: self-contained dwellings

- (1) The objective of this clause is to encourage seniors housing in the form of selfcontained dwellings so as to increase the supply and diversity of housing that meets the needs of seniors in the R2 – Low Density Residential zone.
- (2) For the purposes of this clause **Seniors** are any of the following:
  - (a) people aged 55 or more years,
  - (b) people who are resident at a facility at which residential care (within the meaning of the Aged Care Act 1997 of the Commonwealth) is provided,
  - (c) people who have been assessed as being eligible to occupy housing for aged persons provided by a social housing provider.
- (3) Council must not consent to a development application for seniors housing in the form of self-contained dwellings in Zone R2 Low Density Residential unless the proposed development complies with the standards specified below:

- (e) **Site size**: The size of the site for a group of self-contained dwellings must be at least 1000m<sup>2</sup>;
- (f) **Site frontage:** The site frontage must be at least 20 metres wide measured at the building line;
- (g) **Height:** The height of all buildings in the proposed development must be 8.5 metres or less;
- (h) **Density and scale:** The density and scale of the buildings when expressed as a floor space ratio is 0.5:1 or less;
- (i) **Parking:** A minimum of I car space is to be provided for each dwelling; and
- (j) The standards specified in Schedule 3 Standards applying to selfcontained dwellings of the State Environmental Planning Policy (Housing for Seniors or People with a Disability) 2004
- (5) Despite clause 4.1 land on which development has been carried out under this clause may be subdivided with the consent of the consent authority.
- (6) A consent authority must not consent to a development application made pursuant to this Clause unless:
  - (a) a condition is imposed by the consent authority to the effect that only those persons referred to in subclause (2) may occupy any accommodation to which the application relates, and
  - (b) the consent authority is satisfied that a restriction as to user will be registered against the title of the property on which development is to be carried out, in accordance with section 88E of the Conveyancing Act 1919, limiting the use of any accommodation to which the application relates to those persons referred to in subclause (2).

### 2.11 SP2 – Infrastructure Zone Review

Council, in preparing the conversion of KLEP 1998 to the SILEP (Kogarah LEP 2012) sought the Department of Planning's support in zoning certain sites SP2 – Infrastructure.

These included:

 Land that was zoned Special Uses 5(a) under KLEP 1998 identified as key infrastructure, being rezoned SP2 Infrastructure: this applies to St George Private and Public Hospitals; Kogarah Fire Station; Calvary Hospital and key utility infrastructure sites including water supply, electricity distribution infrastructure and telecommunications infrastructure;

- Land zoned Special Uses 5(b) Special Uses (Railway) being zoned
   SP2 Infrastructure consistent with Planning Direction 10-001;
- iii. Land zoned Special Uses 5(a) under KLEP 1998 and currently used as an educational establishment (both private and public).
- iv. All other existing land zoned Special Uses 5(a), including churches and church properties, child care centres, community facilities, aged housing and others being rezoned to either the adjacent zone or a compatible zone to reflect the land use, subject to land owners confirming that this change in zoning complies with the requirements of SEPP 55.

As a result, a direct conversion of the zoning of land meeting the above requirements was undertaken in the conversion of KLEP 1998 to Kogarah LEP 2012.

A review has now been undertaken to identify additional sites that are in the ownership of key infrastructure and educational providers to ensure that land in their ownership is correctly identified as SP2 – Infrastructure.

Table 16 below identifies those additional properties which are proposed to be rezoned to SP2 – Infrastructure. Maps and discussion relating to each of the affected properties is included at **Appendix 7**.

Table	16: S	P2 Infra	structure	Zonings
-------	-------	----------	-----------	---------

Affected Properties	Reason	Current Zoning	Proposed Zoning
Block bounded by	In the ownership	R2 – Low	SP2 –
Palmerston Street, Victor	of Minister for	Density	Educational
Street, Gladstone Street	Education and	Residential and	Establishments
and Victoria Street, Kogarah	Training	REI – Public	
		Recreation	
No.'s 30-38 Belgrave Street	Health	B4 – Mixed Use	SP2 – Health
and No.'s 4-10 South	Administration	zone	Services
Street, Kogarah	Corporation (St		Facilities
	George Private		
	Hospital)		
No.'s 70-72 and No.'s 80-82	Part of Calvary	R2 – Low	SP2 – Health
Jubilee Avenue, No.'s 91-	Hospital	Density	Services
105 and 109-111 Rocky		Residential	Facilities
Point Road and 40-46 & 52			
Ercildoune Avenue,			
Beverley Park			
No.'s 17-19 Broughton	Part of St Finbar's	R2 – Low	SP2 –
Street, Sans Souci	Primary School,	Density	Educational
	Sans Souci	Residential	Establishments

Affected Properties	Reason	Current Zoning	Proposed Zoning
No. 170 Connells Point Road, Connells Point	Part of Connells Point Public School	R2 – Low Density Residential	SP2 – Educational Establishments
No. 29A Greenacre Road, South Hurstville	In the ownership of Catholic Education Office	RE2 – Private Recreation	SP2 – Educational Establishments
Lot I, DP122877 & Lot I, DP122875 (known as No. 30 Maher Street), Hurstville	Part of Hurstville Public School	R2 – Low Density Residential	SP2 – Educational Establishments
No.'s 51-69 Woids Avenue, No. 50 Bellevue Parade and No. 56 Bellevue Parade, Allawah	St George Christian School	R2 – Low Density Residential	SP2 – Educational Establishments
Part of No. 4 Water Street, Sans Souci	Public Infrastructure – Water Police/ Maritime Services	REI – Public Recreation	SP2 – Emergency Services Facilities

Council has also been recently made aware of the sale of land that is currently zoned SP 2- Infrastructure, being the rear portion of Lots 4 & 5, DP 7814 (No 279) Rocky Point Road, Sans Souci. The subject site was previously in the ownership of Telstra and was vacant land to the rear of the existing telephone exchange on Rocky Point Road.

A verbal request has been made by the now owner of the site to have the land rezoned to R2 - Low Density Residential, which is consistent with the adjoining land. It is considered that this request is appropriate and as such it is recommended that the land be rezoned to R2 - Low Density Residential.

### 2.12 Review of Open Space Lands

There are a number of open space and natural environment areas that, after being investigated through a land use audit, are proposed to be rezoned to reflect their current or most suitable land use and their ownership status.

The review of open space can be divided into three (3) categories:

- Land that is currently used as open space, but is not zoned as REI Public Recreation. The majority of the land identified in this category is already in Council's ownership however some sites are in the ownership of the Crown.
- 2. Land currently zoned REI Public Recreation that is proposed to be rezoned to another, more appropriate zone.

3. Land currently zoned RE2 – Private Recreation that is proposed to be rezoned to another, more appropriate zone.

### 2.12.1 Land proposed to be zoned REI – Public Recreation

This category includes sites that are currently used and maintained as open space, but are not zoned as open space (REI – Public Recreation) under Kogarah LEP 2012.

These sites are identified on Council's open space land register as recognised parks and public reserves (usually with park/reserve names) however the current zoning does not reflect the use.

Table 17 below identifies those sites proposed to be rezoned to REI - Public Recreation to provide consistency with the existing land use. Further discussion relating to each site, including maps indicating the existing zone under KLEP 2012 and proposed zoning are included in the Open Space Review (2014) which is attached separately.

Some of these sites are also proposed to be reclassified and these will be discussed under the reclassification component of the Planning Proposal.

Location	Current zoning	Proposed Zoning
PJ Ferry Reserve	R2 – Low Density	REI – Public
No. 147B Bellevue Parade, Allawah (Lot 34, Sec 5, DP2792)	Residential	Recreation
Burgess Street Reserve	R2 – Low Density	REI – Public
22R Targo Road, Beverley Park Lot C, DP 360949	Residential	Recreation
Moore Park	R2 – Low Density	REI – Public
No. 22A Ferry Avenue, Beverley Park	Residential	Recreation
Lot 159, DP 19288		
Moore Park	R2 – Low Density	REI – Public
No. 33 Lobb Crescent, Beverley Park	Residential	Recreation
Part Lot 160, DP 19098	Residential	
Dover Park	W2 – Recreational	REI – Public
No. 422A Princes Highway, Blakehurst	Waterways	Recreation
Lot 7314, DP 1153780		
West Street Reserve	R2 – Low Density	REI – Public
No. 212A West Street, Blakehurst	Residential	Recreation
Lot 2, DP 547806		
Lot E, DP 16495		
Lot D, DP 16495		

### Table 17: Land Proposed to be Zoned REI

Location	Current zoning	Proposed Zoning
Lower West Street Reserve No. 177 Bellevue Parade, Carlton Lot 20, DP 527191	IN2 – Light Industrial	REI – Public Recreation
Carss Bush Park No. 999 Beach Street, Blakehurst Part Lot I, DP 177114 Part Lot 4, DP 668319 Part Lot I, DP 10109360	R2 – Low Density Residential	REI – Public Recreation
Tilley Reserve No. 4 Andover Street, Carlton Lot 108, DP 1916 Road	R3 – Medium Density Residential	REI – Public Recreation
Duggan Park 71A Greenacre Rd(LOT: 411 DP: 593759); 71P Greenacre Rd (LOT: 421 DP: 839908); 73A Greenacre Rd (LOT: 431 DP: 600544); 83 Greenacre Rd (LOT: 48 DP: 68400); 83A Greenacre Rd (LOT: 471 DP: 591227); 83B Greenacre Rd (LOT: 502 DP: 598400); 83C Greenacre Rd (LOT: 522 DP: 598002); 85 Greenacre Rd (LOT: 49 DP: 6840); 85A Greenacre Rd (LOT: 501 DP: 596285); 20A Homedale Cres (LOT: 642 DP: 710281); 22A Homedale Cres (LOT: 632 DP: 600012); 28A Homedale Cres (LOT: 601 DP: 597739); 2B Homedale Cres (LOT: 33 DP: 867976); 6A Homedale Cres (LOT: 691 DP: 1045748); 75R Greenacre Rd (LOT: 441 DP: 739600) 77R Greenacre Rd (LOT: 451 DP: 598565); 779R Greenacre Rd (LOT: 461 DP: 591498); 12R Homedale Cres (LOT: 2 DP: 614036); 16R Homedale Cres (LOT: 2 3 DP: 618082); 12R Homedale Cres (LOT: 2 DP: 591621); 26R Homedale Cres (LOT: 612 DP: 616832); 93R Greenacre Rd (LOT: 2 DP: 613499)	R3 – Medium Density Residential	REI – Public Recreation

Location	Current zoning	Proposed Zoning
No. 243A Connells Point Road, Connells Point (Lot 4, DP 572695)	E4 – Environmental Living	REI – Public Recreation
Queens Road Reserve No. 251A Connells Point Road, Connells Point (Lot B, DP 364195)	E4 – Environmental Living	REI – Public Recreation
Arrowsmith Park No. 740 King Georges Road, Hurstville Part lot 3 & 4, DP 136481 Road	R2 – Low Density Residential	REI – Public Recreation
Empress Reserve No. 8 George Street, Hurstville (Lot 4, DP 660854)	R2 – Low Density Residential	REI – Public Recreation
St Georges Parade Reserve No. 19 St Georges Parade, Hurstville Lot 14, Sec 1, DP 2751	R3 – Medium Density Residential	REI – Public Recreation
Woniora Gardens No. 588 Railway Parade, Hurstville (Lot 2, DP 880679)	B4 – Mixed Use	REI Public Recreation
Elizabeth Corry Reserve End of Wyee Street , Kogarah Bay	R2 – Low Density Residential	REI – Public Recreation
Ellen Subway Gardens, Mortdale Part Lot 10, Sec 1, DP 1884; Part Lot 1, DP 1181159;	B2 – Local Centre	REI – Public Recreation
Road	R2 – Low Density Residential	
Charles Street Reserve, Oatley Roadway	E4 – Environmental Living	REI – Public Recreation
Lapham Reserve No. 2A Beverley Crescent, Penshurst Lot I, DP 181450	E4 – Environmental Living	REI – Public Recreation
Anderson Park No. 75 Vista Street, Sans Souci (Lot I, DP 181450/Part Road)	E4 – Environmental Living	REI – Public Recreation

Location	Current zoning	Proposed Zoning
The Boulevarde Reserve, Sans Souci Road	Part E4 – Environmental Living and R2 – Low Density Residential	REI – Public Recreation
Claydon Reserve No.'s 47-49 Ramsgate Road, Sans Souci (Part Lot 7, DP 11558, Part Lot 6, DP 11558, Part Road, Part Water)	E4 – Environmental Living and W2 – Recreational Waterways	REI – Public Recreation
Len Renyolds Reserve No. 255 The Promenade, Sans Souci (Lot 7045, DP 1127660 and Part Road)	E4 – Environmental Living	REI – Public Recreation
Northcote Street Reserve No. 87 The Promenade, Sans Souci (Lot 651, DP 1000210)	E4 – Environmental Living	REI – Public Recreation
Grosvenor Road Reserve No. 6 Grosvenor Road (Lot 107, DP 1999) and No. 11 Tavistock Road (Lot B, DP 346012), South Hurstville	R2 - Low Density Residential	REI – Public Recreation
Ma An Shan Friendship Park No.'s 143-147 West Street, South Hurstville Lot I & 2, DP 206385 and Lot 58, Sec 2, DP 5453	R2 - Low Density Residential	REI – Public Recreation

#### 2.12.2 Land proposed to be rezoned from REI – Public Recreation

The following sites are parcels of land that are currently zoned **REI – Public Recreation** that Council is proposing to rezone to another, more appropriate zone for the reasons listed below:

#### (a) Elizabeth Street Reserve, Allawah (section of roadway)

This portion of land forms part of the road reserve with car parking and several trees. The parcel is not used as open space and adjoins a section of roadway currently zoned R2 - Low Density Residential.

It is proposed that this parcel be rezoned to R2 - Low Density Residential, consistent with the adjoining road.



Figure 9: Existing zoning (KLEP 2012)

Figure 10: Proposed zoning (KLEP 2012)

#### (b) IA Stuart Street, Blakehurst (Lot 2, DP 794233)

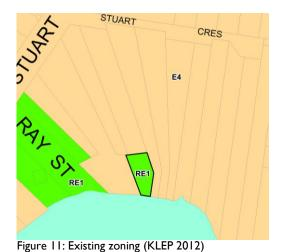
This is a 338m<sup>2</sup> parcel of land that is an isolated foreshore lot that was acquired by Council to form a Regional Open Space Corridor that included Ray Street Reserve and adjoining private lands under the County of Cumberland Plan (1951).

The NSW Government has since abandoned the acquisition of land along this section of the foreshore for the creation of a regional open space corridor in this location and as such the property is now an isolated parcel of land with no public access, other than from the water.

The adjoining sites, which are in private ownership were previously zoned 6(b) – Regional Open Space under Kogarah LEP 1998. After consultation with the Department of Planning (the acquisition authority for these sites), the 6(b) – Regional Open Space zoning was abandoned and the adjoining sites zoned E4 – Environmental Living in the Kogarah LEP 2012.

The parcel is landlocked and is only accessible from the water. It is recommended that the parcel be rezoned to R2 - Low Density Residential, consistent with the adjoining zoning.

It is also proposed to reclassify the land from "community" to "operational" land and consider disposal of the land.



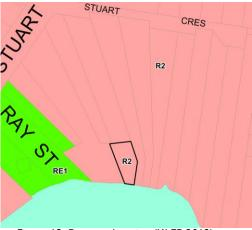


Figure 12: Proposed zoning (KLEP 2012)

### (c) 52 Waratah Street, Blakehurst (Part Lot 19, DP 663247)

This land forms part of the Kyle Williams Home Trust at No. 52 Waratah Street, Blakehurst and is in private ownership. The subject site contains a dwelling which is identified as an item of Environmental Heritage in Kogarah LEP 2012.

The site is approximately 2.43ha, with the majority of the site heavily vegetated. The site adjoins Kyle Williams Reserve (in Council ownership), which is also heavily vegetated and contains Ecologically Endangered Communities (EECs).

The majority of vegetation in the eastern portion of the site is sandstone derived with the main species being Angophora costata, Corymbia gummifera, Eucalyptus pilularis and Eucalyptus piperia.

Vegetation within the western portion of the site is similar to Sandstone Gully Forest/Rainforest above floodable areas grading to Swamp Oak Forest and Mangroves along the foreshore.

Two (2) EECs occur on the site, these include the Swamp Oak Floodplain Forest and Southern Sydney Sheltered Forest<sup>3</sup>. A Development Application is currently with Council for use of the site as a Group Home/Respite Day Care Facility.

In order to protect the remainder of the site from further redevelopment in the future, it is recommended that the portion of the site currently zoned REI – Public Recreation be rezoned to E2 – Environmental Conservation zone (Refer to Figure 14 below).

The objective of this zone is to:

- To protect, manage and restore areas of high ecological, scientific, cultural or aesthetic values.
- To prevent development that could destroy, damage or otherwise have an adverse effect on those values.

<sup>&</sup>lt;sup>3</sup> Flora and Fauna Assessment prepared by Travers Bushfire and Ecology (February 2014) prepared for the Development Application for Group Home/Respite Day Care Centre

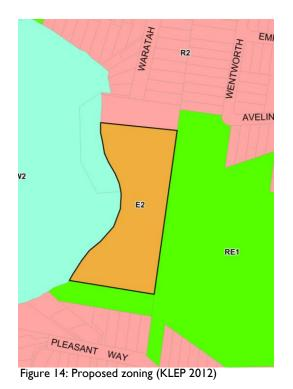
The permitted land uses also differ significantly between the zones, with the E2 – Environmental Conservation zone being more restrictive than the REI – Public Recreation zone. Table 12 below provides a comparison between the REI and E2 zones (Note: text in black represents land uses that must be included in the E2 zone):

# Comparison of REI – Public Recreation zone and E2 – Environmental Conservation zone

<b>REI – Public Recreation Zone</b>	E2 – Environmental Conservation
	Zone
I Objectives of zone	l Objectives of zone
<ul> <li>To enable land to be used for public open space or recreational purposes.</li> </ul>	• To protect, manage and restore areas of high ecological, scientific, cultural or aesthetic values.
To provide a range of recreational settings and activities and compatible land uses.	• To prevent development that could destroy, damage or otherwise have an adverse effect on those values.
• To protect and enhance the natural environment for recreational	2 Permitted without consent
purposes.	Environmental protection works
2 Permitted without consent	3 Permitted with consent
Building identification signs; Business identification signs; Environmental protection works	Environmental facilities; Flood mitigation works; Information and education facilities; Jetties; Roads
3 Permitted with consent	4 Prohibited
Boat launching ramps; Car parks; Child care centres; Community facilities; Emergency services facilities; Environmental facilities; Information and education facilities; Jetties; Kiosks; Markets; Recreation areas; Recreation facilities (indoor); Recreation facilities (major); Recreation facilities (outdoor); Respite day care centres; Restaurants or cafes; Roads; Signage; Water recreation structures	Business premises; Hotel or motel accommodation; Industries; Multi dwelling housing; Recreation facilities (major); Residential flat buildings; Restricted premises; Retail premises; Seniors housing; Service stations; Warehouse or distribution centres; Any other development not specified in item 2 or 3
4 Prohibited	
Any development not specified in item 2 or 3	



Figure 13: Existing zoning (KLEP 2012)



### (d) 21 A Queens Road, Connells Point (Lot E, DP373733)

No 21A Queens Road, Connells Point was acquired by Council to form a foreshore link to Redin Place Reserve. The continuation of the foreshore link however has now been abandoned and the lot remains as an isolated parcel of open space, only accessible from the water.

The subject site is currently leased to the adjoining land owners at No. 15 and No. 21 Queens Road, as an extension to their private open space and provides these properties with waterfront access. The subject site contains landscaping, steps and two (2) private jetties.

The parcel is landlocked and is only accessible from the water. It is recommended that the parcel be rezoned to R2 - Low Density Residential, consistent with the adjoining zoning.

It is also proposed to reclassify the land from "community" to "operational" land and consider disposal of the land.



Figure 15: Existing zoning (KLEP 2012)



Figure 16: Proposed zoning (KLEP 2012)

# (e) Nos 4 & 10 Water Street, Sans Souci (Sans Souci Park) (Lot 507 & 519 DP 752056)

No. 4 Water Street currently contains a building adjacent to Water Street, which houses the Water Police and Maritime Services/Department of Fisheries. The remainder of the site contains a boat mooring facility and waterway. The site is non-Council owned land in the ownership of the Crown and is currently zoned REI – Public Recreation.

No. 10 Water Street currently houses the Sans Souci Bathers Pavilion, which is listed as an item of Environmental Heritage in Kogarah LEP 2012 and forms part of Sans Souci Park.

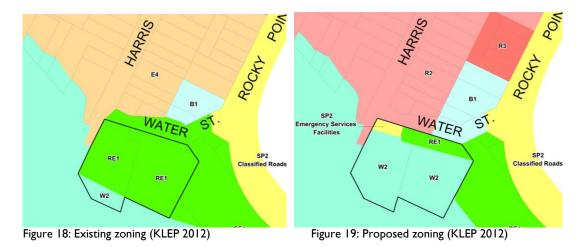
The site is non-Council land however Council has care and control of the land. The majority of the site is currently zoned REI – Public Recreation. The remainder of the area currently zoned REI is waterway.

It is proposed to amend the zoning relating to these sites to better reflect the current land uses and geography.

In this regard, it is proposed that the area of land containing the building at No. 4 Water Street be rezoned to SP2 – Emergency Services Facilities and the remainder of the site W2 – Recreational Waterways.

It is proposed to retain the REI zone for the portion of land at No. 10 Water Street that contains the Sans Souci Bathers Pavilion building and rezone the portion that is water to W2 - Recreational Waterways.



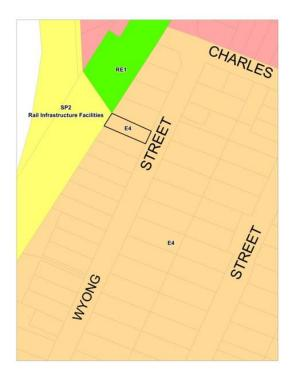


## (f) No 8A Wyong Street, Oatley (Lot 15, DP 746853)

No. 8A Wyong Street is open space that is situated between two dwellings and adjoins the railway reserve however there is no access from this parcel of land onto the adjoining reserve. The land previously contained playground equipment, however this was removed due to its age and lack of use.

The subject site is currently zoned E4 – Environmental Living and the area has been identified as low usage as open space. Council currently maintains the site (grass mowing) and there is no equipment or furniture situated in the park.

The subject site does not provide any community benefit in that it does not provide linkages to other existing open space. It is considered appropriate to convert the zoning to R2 - Low Density Residential and reclassify the parcel from "community" to "operational" land and consider disposal of the land.



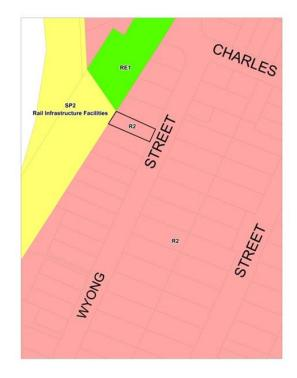


Figure 19: Existing Zoning (KLEP 2012)

Figure 20: Proposed Zoning (KLEP 2012)

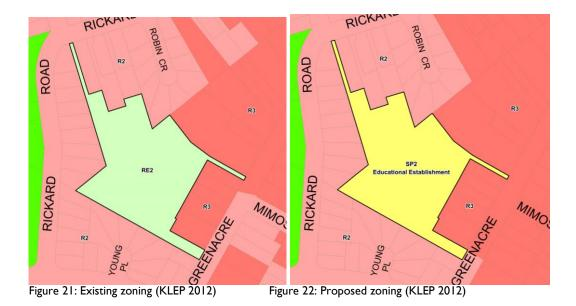
#### 2.12.3 Land proposed to be rezoned from RE2 - Private Recreation

#### 29A Greenacre Road, South Hurstville (Lot 4, DP 790242)

The subject site was previously the South Hurstville Bowling Club but has been recently sold to the Catholic Archdiocese of Sydney. It is currently zoned RE2 – Private Recreation.

It is considered that the long term use of the site will be an educational establishment and as such the zone should reflect the future use.

It is recommended that the site be rezoned to SP2 – Educational Establishment.



# 2.9.4 Strategic Open Space Link from Denman Street Reserve to Quarry Reserve

A number of properties in Hillcrest Avenue and Denman Street have been identified as necessary to allow creation of a link from Poulton Park / Quarry Reserve through to Hillcrest Avenue (Denman Street Reserve) and that notional link is currently identified in Kogarah LEP 2012 and previously in Kogarah LEP 1998.

Denman Street Reserve is a small local park on the corner of Hillcrest Avenue and Denman Street. The proposal recommends reconfiguring the existing open space zoning which is intended to provide an important strategic open space link from Hillcrest Avenue to Quarry Reserve. Council already owns a portion of the open space linkage, and it is proposed to rezone additional land in order to create a wider open space link which would increase visibility from the street and public surveillance of the open space.

Accordingly, the following zoning amendments are proposed in this locality:

- Rezone No 48 Hillcrest Avenue being part Lot I, DP 301462, part Lot I, DP 302286, part Lot I, DP 1091946 Lot I DP 1091946 which is in Council's ownership and is currently used as open space from R2- Low Density Residential to REI Public Recreation.
- No 54 Hillcrest Avenue (Lot B DP 442009) is a triangular portion of land owned by Council and zoned R2 – Low Density Residential. It is proposed to rezone this site to REI – Public Recreation to enhance public access through this area by making use of Council's land, and enabling REI – Public Recreation zonings to be removed from some of the surrounding privately owned land.
- Rezone No 56 Hillcrest Avenue (Part Lot A, DP 442009) which is currently zoned REI Public Recreation to R2 Low Density Residential. The affected

land is in private ownership (approximately 72m2) and is not required as part of the proposed open space linkage.

- Rezone part of No 58 Hillcrest Avenue (Part Lot 9, DP 6816) which is currently zoned REI Public Recreation to R2 Low Density Residential. The affected land is in private ownership (approximately 9m2) and is not required as part of the proposed open space linkage.
- Reconfigure the zoning on No I Denman Street (Part Lot 7 DP 666115) which is predominantly zoned R2 – Low Density Residential with a REI – Public Recreation strip running diagonally through the site. It is proposed to reconfigure the zoning of the site to zone a portion at the rear as REI – Public Recreation and retain the remainder of the site as R2 – Low Density Residential.
- Rezone a small portion (approximately 25m2) in the north east corner of 3 Denman Street (Part AL: A DP 191431) from R2 – Low Density Residential to REI – Public Recreation.
- Rezone a small portion to the rear of No 5 Denman Street (Part Lot 12, DP 236321), adjoining the storm water channel (approximately 23m2) from R2 Low Density Residential to RE1 Public Recreation to provide a viable pedestrian link.

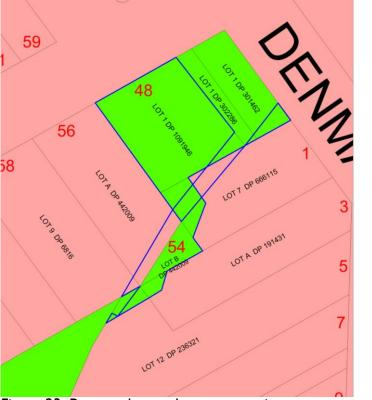


Figure 23: Proposed amendments to zoning

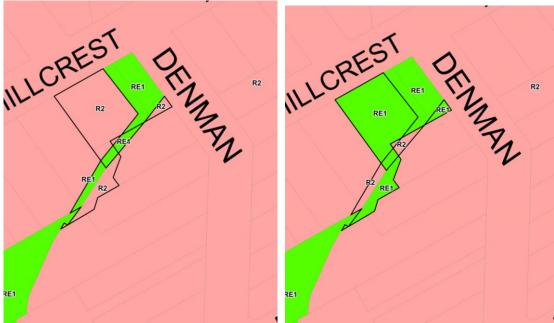


Figure 24: Existing zoning (KLEP 2012)

Figure 25: Proposed zoning (KLEP 2012)

### 2.10 Classification of Land

Council is required by the *Local Government Act 1993* to classify all land vested in it (public land) as either 'community' or 'operational'. Land automatically becomes 'community' land if it is not otherwise classified within 3 months of being acquired by Council.

The purpose of classification is to identify land that should be kept for use by the general public (community), such as parks, and land which need not (operational), such as a works depot or car park. The major consequence of classification is that it determines the ease or difficulty with which land may be sold, leased or licensed.

Land classified as community land must not be sold (except in very limited situations) and there are limits on how long Council may lease or license community land. No such restrictions apply to land classified as operational land.

Reclassification is the process whereby the classification of public land is changed from 'operational' to 'community' or from 'community' to 'operational'.

Clause 5.2 of the SILEP relates to the classification and reclassification of public land and land to which this clause applies is identified in Schedule 4. It should be noted that land that is already classified as "community" or "operational" does not need to be included in Schedule 4. It only needs to be included where it is Council's intention to change the classification of that land. Table 18 below identifies land which is proposed to be reclassified from "community" to "operational" and the reasons for this reclassification. Maps of each of the sites are included in **Appendix 5.** 

Site	Current	and from "Community" <b>Proposed Zone &amp; Use</b>	' to "Operational" Potential Financial
Description	Zone		Benefit
IA Stuart Crescent, Blakehurst (Lot 2, DP 794233)	REI	Proposed to be rezoned to R2 – Low Density Residential. Isolated foreshore lot which is only accessible via private property or the water. Potential sale of the site to adjoining owner to provide waterfront access	Classification to operational allows for the sale to adjoining owner. Potential sale would generate revenue for Council.
No. 21A Queens Road, Connells Point (Lot E, DP: 373733)	REI	Proposed to be rezoned to R2 – Low Density Residential. Isolated foreshore lot which is only accessible via private property or the water. Currently the land is leased to the adjoining owners at No 15 and No 21 Queens Road.	Classification to operational allows for the continuation of the lease or sale to the adjoining owners. Potential sale would generate revenue for Council.
No. 8A Wyong Street, Oatley (LOT: 15 DP: 746853)	E4	Proposed to be rezoned to R2 – Low Density Residential. Subject site adjoins the railway reserve to the rear of the site however there is no direct access to the reserve. The parcel is adjoined by residential dwellings and provides no link to existing open space corridors.	Classification to operational allows for sale of the site. Potential sale would generate revenue for Council.

## Table 18: Reclassification of Land from "Community" to "Operational"

In accordance with s29 of the Local Government Act 1993 (LGA), Council must arrange a public hearing where it is proposed to reclassify community land to operational land:

#### 29 Public hearing into reclassification

- (1) A council must arrange a public hearing under section 68 of the Environmental Planning & Assessment Act 1979 in respect of a proposal in a draft local environmental plan to reclassify community land as operational land as if it had received and decided to deal with a submission as referred to in that section that the land be so reclassified.
- (2) A council must, before making any resolution under section 32, arrange a public hearing in respect of any proposal to reclassify land as operational land by such a resolution.

As part of the exhibition of the Planning Proposal, it is proposed that a public hearing will be arranged to comply with the requirements of s29 of the LGA.

## PART 3 JUSTIFICATIONS

### 3.1 Need for the Planning Proposal

#### I. Is the planning proposal a result of any strategic study or report?

The amendments outlined in the planning proposal are the result of a number of detailed studies/strategy documents that have been prepared over the last 18 months, including:

- Kogarah 2031 Housing Strategy
- Kogarah Employment Lands and Economic Development Strategy (SGS:2013)
- Open Space Review (KCC:2014)

### Kogarah 2031 Housing Strategy

Planning for housing across the City of Kogarah is an important part of Council's responsibilities. The Sydney metropolitan area is growing, with the population steadily increasing and demographics shifting. These changes are consequently impacting on the City of Kogarah.

We have an ageing population but still have growth in new families. Providing housing to suit the needs of our population as they move through different life stages is needed. This includes opportunities for young people and young families to set up their own homes in the area, and for older residents to downsize to smaller dwellings. Even without any increase in population there would still be demand for new housing as peoples' housing needs change over time, with children leaving home and wanting to stay locally or parents wishing to down size and still be close to longstanding friends and family.

Council is proposing a new plan for the City which is intended to create a framework that will deliver housing to meet the needs of Kogarah's current population and the needs of future generations. The aim of the plan is to ensure that there is a sufficient supply of different housing types over the next 20 years to meet the needs of our growing community.

#### Refer to Kogarah 2031 Housing Strategy

# Kogarah Employment Lands and Economic Development Strategy (SGS:2013)

SGS Economics and Planning was commissioned by Kogarah City Council (funding received from the NSW Department of Planning) to complete an employment lands study and economic development strategy to inform the Standard Instrument LEP. A number of analytical tasks were conducted as a part of this study including a policy review, economic profiling, an audit of current employment lands, demand forecasting, stakeholder consultation and feasibility testing.

The following key points were identified through the economic profile:

- There were a total of 15,800 jobs located in Kogarah as of 2006.
   Kogarah LGA is specialised in the health and finance sectors with the majority of jobs in 'Health Care and Social Assistance' (33.7%) and the 'Financial and Insurance Services' industry (13.2%).
- Kogarah LGA is forecast to meet its Subregional employment capacity target: Kogarah LGA's employment is projected to increase by a total of 5,747 jobs from 2006 to 2031 and 5,588 jobs from 2011 to 2036. The projected employment level for 2031 is above the additional employment capacity target of 4,000 jobs to 2031 which was specified for the LGA in the draft South Subregional Strategy.
- Employment is driven heavily by several big players including the St George bank, St George Public and Private Hospitals, St George TAFE, the Australian Taxation Office (ATO) office in Hurstville and police stations in Hurstville and Kogarah centres. Together these employers comprise approximately 63% of total employment in Kogarah LGA.
- Employment self-containment and self-sufficiency rates are low: Kogarah LGA has a low self-containment rate of 16.6% compared to other LGAs in the St George-Sutherland Sydney Statistical District (SSD). More than two-thirds (70.8%) of Kogarah's residents are employed in the surrounding LGAs (Hurstville, Rockdale, Sutherland Shire and Botany Bay) and City of Sydney. The self-sufficiency rate of 23.5% (local jobs filled by local residents) in the Kogarah LGA is also lower than the other St George-Sutherland region LGAs. This is likely to result from a mismatch between locally available jobs and the skills of the local labour force.
- Compared to other subregions, Kogarah has a lower share of home based workers. The number of home based workers in Kogarah in 2006 represented 2.8% of the total employed residents in the LGA, with the highest incidence of home based work occurring in the "professionals" occupation (35%). This is slightly lower than the rate in St George-Sutherland SSD (3%) and also lower than the average share of 4.2% across the Sydney SD.
- Growth in employment in Kogarah LGA is likely to be driven by the health (3,205 jobs), public administration (803 jobs) and education (432 jobs) sectors.
- Employment land prices have remained relatively stable since a peak in 2009.
- Median sales prices for commercial properties range between \$850,000 -\$950,000, while median prices for commercial strata have stayed between \$500,000 - \$600,000 since a peak in 2006 (\$700,000).

### Key Findings for the Kogarah LGA

The following provides an overview of the key findings drawn from the analysis undertaken by SGS:

#### a. Kogarah LGA serves a local convenience retail role

Kogarah LGA serves a relatively limited retail role compared to neighbouring LGAs.

Kogarah also lacks a prominent food retailing precinct, such as an 'eat street' or night-time restaurant strip, particularly compared to the Hurstville LGA.

As such, the Kogarah LGA, and more specifically Kogarah Town Centre has a more local role in the retail hierarchy of the St George- Sutherland region.

Viewed in isolation, there appears to be an undersupply of higher order retail and supermarket retail in Kogarah - two (2) to three (3) additional supermarkets, depending on their size, could be supported in the LGA.

#### b. Kogarah commercial office market is dominated by several big players and smaller suburban type tenants, but there are vacancies and weak demand

The Westpac/St George Bank in Kogarah Town Centre and the ATO office in Hurstville centre are major office employers in each centre. The location of the ATO office in Hurstville was a strategic decision (i.e. no strong link to the local population) and was not due to any favourable office market features, while the bank has an historical link to the region. The ATO has since indicated closure of that office.

# c. Growth in employment in LGA is likely to be driven by the health, public administration and education

The top three (3) industries of forecast growth are expected to be in 'Health Care and Social Assistance' (3,205 jobs), 'Public Administration and Safety' (803 jobs) and 'Education and Training' (432 jobs). These industries are local population servicing industries, with the exception of the ATO.

The top three (3) Broad Land Use Categories (BLC) of forecast growth are expected to be Special uses (health related), Retail Main Street and Dispersed Activities (education & health).

# d. There will be negative growth in urban services (local industrial type development), light manufacturing and business park type uses

Although the financial industry is currently a large employer in the LGA, this is mainly due to the location of the Westpac/St George Bank in Kogarah Town Centre. Consultation indicated that this use is self-contained and that

there are no synergies flowing to other finance sector jobs in Kogarah from the presence of the headquarters.

# e. Kogarah's employment precincts have capacity to cater for the forecast future growth but there are some precincts that might need to be considered for expansion

Analysis indicates that there is existing capacity in the majority of local neighbourhood centres which indicates that there is no strong pressure to expand these centres.

The Kogarah Town Centre is facing the greatest shortage in capacity which is being driven by growth in medical industries. Hurstville is also facing a shortage driven by health care and public administration industries, however it is considered that nearby neighbourhood centres (eg Carlton, Allawah) could accommodate the spill over demand.

# f. Kogarah LGA could support an additional two (2) to three (3) supermarkets

There is demand for around 21,000m<sup>2</sup> of supermarket and grocery floorspace in the Kogarah LGA. The land audit undertaken by SGS found that there is currently 13,472m<sup>2</sup> supermarket and grocery floorspace in the LGA, which represents an undersupply of approximately 7,500m<sup>2</sup>.

This indicates that either some supermarket and grocery expenditure is currently being captured by surrounding LGAs (Hurstville Central, Rockdale Plaza, Sylvania Southgate) or that this demand is being met by the existing floorspace within the Kogarah LGA (which would mean existing supermarkets are trading at higher turnover levels).

At any rate, the analysis indicates that two (2) to three (3) additional supermarkets, depending on their size, could be supported in the LGA.

# g. Kogarah Town Centre is not an important higher-order retail destination, but serves important civic functions

The Kogarah Town Centre is not a retail based centre like Hurstville Central Business District (CBD) and Rockdale Town Centre. Both the Hurstville and Rockdale LGAs have a much stronger retail offer than Kogarah and it would be difficult to compete with these centres in attracting higher order retail development.

Rather than being a major shopping destination, the Kogarah Town Centre is important as a health and education destination, as well as being a destination for office employment.

However, there is the potential to attract more restaurants to stimulate the night-time economy in the Kogarah Town Centre. The amenity of the Kogarah Town Centre and presence of the hospitals and St George TAFE, as

well as the local population indicate that the fundamentals are there for a night-time economy.

In terms of office development, most demand is for medical suites and smaller locally-oriented professional tenants, such as accountants and legal firms. There is not a strong market for new office development and Kogarah is not as prominent in the office market as Hurstville centre. Nevertheless, Kogarah Town Centre is a more attractive proposition for office development than Rockdale centre.

Growth in Kogarah Town Centre is likely to be driven by future hospital expansions and other associated medical uses.

#### h. Smaller centres serve a local convenience role

The smaller neighbourhood centres in the LGA all provide convenience retail and serve relatively small local catchments.

The smaller centres are characterised by a number of smaller fragmented landowners, which may create issues for future development.

# i. Carlton industrial area is the primary industrial precinct in Kogarah LGA

Carlton industrial area is the primary industrial precinct in the LGA, with smaller industrial areas in South Hurstville and Blakehurst as well as isolated light industrial uses scattered around the LGA.

The Carlton industrial area comprises automotive services, warehousing and some light manufacturing.

The draft South Sub-regional strategy indicates that Carlton, Blakehurst and South Hurstville are 'Category I' industrial areas and should be retained for industrial purposes.

#### j. The Princes Highway has potential to be an enterprise corridor but retail/commercial floorspace would only be feasible if provided in a mixed use development

The Princes Highway contains clusters of retail/commercial uses interspersed along the corridor, mainly on the northern side, between Jubilee Oval to the North and Carss Park in the south. Some of these are non-conforming uses in residentially zoned land.

From a strategic planning perspective there is an imperative to consolidate and expand existing retail along major transport corridors to create enterprise corridors. The legitimacy of enterprise corridors as employment lands is based on their function to cater to retail type uses that are not suited to centres, such as those requiring a very large floorplate and access for large trucks. King Georges Road and Rocky Point Road were considered unsuitable for enterprise corridor uses as most existing commercial clusters already had relevant commercial zones and those uses that were zoned residential were too few and isolated to form a corridor.

Feasibility testing and consultation with real estate agents indicates that for retail/commercial space in enterprise corridors to be feasible it would need to be provided as part of a mixed-use development; where the residential component of the development effectively subsidises the retail floorspace.

The Strategy document identifies a series of broad strategies and actions. These have been considered and where appropriate, are proposed to be implemented as part of this Planning Proposal

# Refer to Appendix 9 – Kogarah Employment Lands and Economic Development Strategy (SGS:2013)

#### **Open Space Review (2014)**

Kogarah has approximately 178 hectares of its local government area (approximately 15% of the total LGA) zoned as open space. Of this, 71 hectares are natural bushland areas, 64 hectares are sports fields, while the remainder is landscaped, open space.

Kogarah's indoor and outdoor facilities are vital to supporting the community needs of a growing population and pressures from medium and high density living. Kogarah City is facing increasing pressures in catering for the open space and recreation demands of the community, due to a combination of current and expected population growth occurring across the Sydney metropolitan region and LGA, and increasing interest in recreation and a variety of activities especially for health and well-being benefits.

There are limited opportunities to significantly increase the amount of open space in the City of Kogarah. The solution for providing passive and active open space for an increasing and changing population therefore relies primarily on strategies to increase the diversity, quality and accessibility of existing open space.

There are a number of open space and natural environment areas that after being investigated through a land use audit, are proposed to be rezoned to reflect their current or most suitable land use and their ownership status.

There are a number of open space and natural environment areas that after being investigated through a land use audit are proposed to be rezoned to reflect their current or most suitable land use and their ownership status.

The review of open space can be divided into three (3) categories:

 Land that is currently used as open space, but is not zoned as REI – Public Recreation. The majority of the land identified in this category is already in Council's ownership however some sites are in the ownership of the Crown.

- 2. Land currently zoned REI Public Recreation that is proposed to be rezoned to another, more appropriate zone.
- 3. Land currently zoned RE2 Private Recreation that is proposed to be rezoned to another, more appropriate zone.

Based on the land use audit and rezoning recommendations, the total area zoned for open space and recreation in Kogarah City, is proposed to increase from 179.6 ha to 182.7 ha.

### Refer to Appendix XX – Open Space Review

2. Is the planning proposal the best means of achieving the objectives or intended outcome or is there a better way?

The planning proposal is the best and only way of achieving Council's intended outcomes. It is necessary to make a formal amendment to Kogarah LEP 2012 to implement land rezonings, incorporate development standards relating to height and FSR and to make other amendments to planning controls.

3. Is there a net community benefit?

Yes: The proposed amendments to the Standard Instrument LEP will enable Council to use the same planning language as other Council's across the State, making it easier for its community to understand the LEP provisions which apply in the City of Kogarah.

The planning proposal aims to incorporate principal development standards and rezone land to provide greater opportunities for housing choice, with particular consideration of the needs of the ageing population. The planning proposal also aims to ensure that the centres within the City are distinctive and vibrant and provide opportunities for employment.

#### 3.2 Relationship to strategic planning framework

4. Is the planning proposal consistent with the objectives and actions contained within the applicable regional or sub-regional strategy (including the Sydney Metropolitan Strategy and exhibited draft strategies)?

The planning proposal is consistent with the following regional and sub-regional strategies:

#### Metropolitan Plan for Sydney 2036

The Metropolitan Strategy for Sydney to 2031: City of Cities - A Plan for Sydney's Future provided the framework to manage Sydney's growth and development to 2031. It outlined a shared vision to guide the activities of State agencies and local government in the Metropolitan Region.

In March 2010, the Department of Planning announced the first five year review of the Metropolitan Strategy. The resulting Metropolitan Plan for Sydney 2036 integrates the strategies, objectives and actions of the Metropolitan Strategy - City of Cities: A Plan for Sydney's Future, and the Metropolitan Transport Plan 2010: Connecting the City of Cities.

The updated Metropolitan Plan ensures that Sydney continues to have a relevant, sustainable plan which endeavours to respond to recent housing and employment growth challenges, including the global financial crisis, housing affordability and climate change.

The Metropolitan Plan proposes nine directions, with relevant strategies which have identified as significant focus areas for Sydney for the next 25 years. These directions address social issues, such as planning for a growing and ageing population, ensuring a wider mix of housing types and costs, improving the capacity of Sydney for housing growth, and to invest in transport and other necessary infrastructure to improve Sydney's quality of living. Economic directions include increasing job growth and the diversity of employment throughout the Sydney region to strengthen Sydney's economy.

#### The Draft South Subregional Strategy

The Draft South Subregional Strategy is an intermediate step in translating the 2005 "Metropolitan Strategy, City of Cities: A Plan for Sydney's Future" to a local level. The Metropolitan Strategy recognises that some issues extend beyond Local Government boundaries and require a subregional planning approach. The south subregion is divided into six distinct localities (Canterbury, Hurstville, Kogarah, Marrickville, Rockdale and Sutherland Shire), each having a significant role to play in achieving the goals and aims of the strategy.

The strategy identifies a hierarchy of town centres, types of employment areas, residential dwelling targets and strategies for accommodating growth in each local government area. Council will be required to ensure that this growth can be accommodated in appropriate locations.

A key action of the current Strategy is for the City of Kogarah to make provision for approximately 2,500 additional dwellings to 2031. This target has been based on the population projections of the 2005 Metrostrategy.

However, the revised requirements under the more recent Metropolitan Plan for the South Subregion stand at 58,000 additional dwellings between 2006 and 2036 and it is anticipated to rise on finalisation of the *Metropolitan Plan for Sydney 2036*. Whilst these updated target have not been applied to individual LGAs, it is anticipated that Kogarah will need to contribute a greater number than the dwellings identified in the current draft South Subregional Strategy.

The draft Strategy also requires Council to accommodate 4,000 additional jobs within the Kogarah LGA, the majority of these (2,500) focused in the Kogarah Town Centre.

The zoning and development standards proposed will result in sufficient additional dwellings to meet the housing targets of the current Draft South Subregional Strategy.

The draft LEP responds to the directions in the Metropolitan and Sub-Regional Strategies by focusing on creating opportunities for residential development that will create greater housing choice, and specifically cater for the ageing population.

5. Is the planning proposal consistent with the local council's Community Strategic Plan, or other local strategic plan?

Bright Future, Better Lifestyle: Community Strategic Plan 2030 is Council's Community Strategic Plan (CSP), representing the aspirations of the people who live, visit and work in the City of Kogarah and setting out the strategic direction which Council will follow in achieving the needs of our community for the next 15 years to 2030.

Bright Future Better Lifestyle, Kogarah 2030, was developed in partnership and close consultation with the community and clearly highlighted the need to plan for the changing needs of our community into the future, including a strategic approach to housing.

The Community Strategic Plan identified the need to provide diverse, sustainable, adaptable and affordable housing options throughout the Kogarah Local Government Area (LGA).

Issues such as housing choice, availability and access to public transport and services were all identified as key factors in facilitating positive housing outcomes for current and future residents of the Kogarah LGA. The Strategic Plan recognises that housing is not just about a physical roof over heads - it is about lifestyle, wellbeing and creating and maintaining the better lifestyle that our residents value in the City of Kogarah.

In developing a plan for additional housing opportunities, Council has undertaken extensive research and investigation into housing trends, policies and our local housing needs, to ensure that the housing options we develop will suit our community's expectations

The Planning Proposal responds to the issues identified by the community in the Community Strategic Plan and helps to achieve the following key goals and strategies:

#### I. A Clean, Green and Sustainable City

- Goal I.I Kogarah's natural areas, including our waterways, local air quality, bushland and foreshore areas are protected and enhanced.
- 1.1.2 Ensure that future land use planning and management enhances and protects open space, biodiversity and natural heritage

### 2. A Liveable and Connected City

#### Goal 2.1 Development in Kogarah maintains and enhances the character and amenity of our neighbourhoods, town centres and local centres.

- 2.1.1 Ensure new development responds to the character of our neighbourhoods and streetscapes.
- 2.1.2 Ensure development responds to environmentally sustainable practices of design.
- 2.1.3 Recognise and enhance our significant heritage through quality urban planning and design.
- 2.1.4 Establish new links and open space corridors.

# Goal 2.2 Housing across the City of Kogarah designed so that it provides choice, is affordable and is suited to the needs of our community.

- 2.2.1 Make available diverse, sustainable, adaptable and affordable housing options through effective land use planning.
- 2.2.2 Provide a mixture of housing types that allow residents to meet their housing needs at different stages of their lifecycle, within the City.
- 2.2.3 Support the location of new higher density development close to our Centres, where there are appropriate services, amenities and public transport.

# Goal 2.3 Kogarah City residents can get to where they need to go in a way that is accessible, safe and efficient.

2.3.4 Provide appropriate levels of public parking in our centres.

# Goal 2.4 Kogarah City Residents are able to walk and cycle safely and conveniently throughout the City.

- 2.4.1 Develop and enhance walking and cycling networks around the City.
- 2.4.2 Promote and support walking and cycling as a viable transport option.
- 2.4.3 Promote and facilitate pedestrian and cyclist safety throughout the City.
- 2.4.4 Maintain and improve pedestrian connectivity in all of our neighbourhoods.

#### 3. A Thriving & Prosperous City

# Goal 3.1 Kogarah Town Centre is recognised as the major medical, financial and educational precinct in the St George Region.

3.1.1 Monitor existing planning controls to ensure quality outcomes are achieved for the long term benefit of the Centre.

# Goal 3.2 Local centres within the City of Kogarah are distinctive and vibrant, providing opportunities for small businesses to flourish throughout the city.

3.2.1 Support and facilitate local centre development programs which contribute to distinctive, vibrant and commercially viable centres.

#### Goal 3.3 Kogarah City has a dynamic and resilient business community that provides employment and training opportunities that meet the needs of local residents.

- 3.3.1 Create opportunities for sustainable local employment.
- 3.3.3 Prepare and implement an economic strategy for the City.
- 3.3.4 Support and facilitate opportunities for Home Bases Businesses to grow and prosper.
- 6. Is the Planning Proposal consistent with applicable State Environmental Planning Policies (SEPPs)?

The Planning Proposal has been assessed against all relevant State Environmental Planning Policies (SEPP). Based on this assessment, Council has concluded that the Planning Proposal is consistent with the applicable SEPPs, as shown in the table in **Appendix XX**.

7. Is the planning proposal consistent with applicable Ministerial Directions (s I I 7 directions)?

An analysis of the consistency with the s117 Directions has been undertaken and is included in **Appendix XX**.

### 3.3 Environmental, Social and Economic Impact

3. Is there any likelihood that critical habitat or threatened species, populations or ecological communities, or their habitats, will be adversely affected as a result of the proposal?

No. There is no likelihood that critical habitat or threatened species, populations or ecological communities, or their habitats, will be adversely affected as a result of the Planning Proposal.

All of the land that is proposed to be rezoned to allow increased residential densities is currently zoned residential and is urban land. The Planning Proposal aims to introduce the E2 – Environmental Conservation zone to land at No. 52 Waratah Street, Blakehurst.

The site is approximately 2.43ha, with the majority of the site heavily vegetated. The site adjoins Kyle Williams Reserve (in Council ownership), which is also heavily vegetated and contains Ecologically Endangered Communities (EECs).

The majority of vegetation in the eastern portion of the site is sandstone derived with the main species being Angophora costata, Corymbia gummifera, Eucalyptus pilularis and Eucalyptus piperia.

Vegetation within the western portion of the site is similar to Sandstone Gully Forest/Rainforest above floodable areas grading to Swamp Oak Forest and Mangroves along the foreshore.

Two (2) EECs occur on the site, these include the Swamp Oak Floodplain Forest and Southern Sydney Sheltered Forest.

4. Are there any other likely environmental effects as a result of the planning proposal and how are they proposed to be managed?

There is no likelihood of adverse environmental impact as a result of this Planning Proposal.

5. How has the planning proposal adequately addressed any social and economic impacts?

The Planning Proposal identifies land for housing, employment and open space to meet the projected needs of the City of Kogarah over the next 20 years, in response to the needs identified in the various strategic documents relevant to the area. It particularly responds to the key demographic characteristics of the City – ageing population, affordability and decreasing household size.

In addition, the Planning Proposal will introduce Principal Development Standards (height and FSR) into Kogarah LEP 2012, making the LEP consistent with all other Standard Instrument LEPs across the State, making it easier for the community, developers and other stakeholders to understand the planning controls provisions which apply in the local government area.

### 3.4 State and Commonwealth Interests

### 6. Is there adequate public infrastructure for the planning proposal?

It is not considered that the Planning Proposal will create the need for additional public infrastructure. The provision of additional dwellings as envisaged in the Housing Strategy will gradually increase the population over the next 20 years.

Council during the exhibition of the Planning Proposal intends to liaise with the key public infrastructure providers, including RMS, Energy Australia and Sydney Water to ensure that there is existing and future capacity of key infrastructure to meet the needs of the future population.

The projected timeframe to 2031 is also anticipated to allow agencies time to increase infrastructure where and when required.

7. What are the views of State and Commonwealth public authorities consulted in accordance with the gateway determination?

Consultation with appropriate State and Commonwealth public authorities has not yet been undertaken. Council will engage with any relevant public authority in accordance with the Gateway Determination.

This section of the planning proposal will be completed following consultation with those public authorities identified in the Gateway Determination.

### Part 4 – Mapping

The Planning Proposal and its associated Annexures are supported by relevant and accurate mapping where appropriate. Mapping has been carried out consistently with the requirements of Standard technical requirements for LEP maps.

### Part 5 – Community Consultation

The Planning Proposal will be placed on public exhibition in accordance with the Gateway Determination.

As a minimum, it is proposed that the community will be notified of the exhibition of the draft Planning Proposal in accordance with the Engagement Strategy as outlined below:

STAKEHOLDERS	PROPOSED ACTION		
General Community	<ul> <li>Detailed information included prominently on Council's website with facility for the community to provide comments through the website portal.</li> </ul>		
	<ul> <li>Exhibition posters and information placed at Council's Customer Service Centre, local libraries and Council's Child Care Centres.</li> </ul>		
Affected Landowners	<ul> <li>A special edition of Kogarah Life (Council's newsletter) with detailed information on the draft Planning Proposal including a feedback form delivered to all residential properties and businesses in the LGA.</li> </ul>		
	<ul> <li>A letter sent to all non-owner occupied residents advising them of the exhibition and the special Kogarah Life edition (so that they can request a copy) and directing them to the information on Council's website. The letter to also advise of the exhibition locations and the dates for close of submissions.</li> </ul>		
Councillors	<ul> <li>Memo sent to all Councillors at least one week prior to the commencement of the exhibition period advising them of the exhibition dates and other relevant information.</li> </ul>		

	<ul> <li>Copies of all of the information available in Councillors Room.</li> </ul>
	<ul> <li>Director – Planning &amp; Environmental Services and Coordinator Strategic Planning available to discuss the contents of the draft plan on a request basis.</li> </ul>
Media	<ul> <li>Media Release sent to Local Paper prior to the commencement of the exhibition.</li> </ul>
	<ul> <li>Advertisement in the local paper and other relevant newspapers (NESB) at the commencement of the exhibition and during the exhibition of the Planning Proposal (2 advertisements in total).</li> </ul>
Government Agencies	<ul> <li>Letters sent to relevant Government Agencies, in accordance with the Department's requirements with relevant information attached.</li> </ul>
Planning & Infrastructure	<ul> <li>Email to the Regional Office advising of the commencement of the exhibition and link to relevant website.</li> </ul>
Internal Council Departments	<ul> <li>Email sent to all relevant staff advising of the commencement of the exhibition period.</li> </ul>
- <b>-</b>	

### Part 6 – Project Timeline

This is outlined in the table below:

Milestone	Timeline Start	Timeline Finish
Anticipated commencement date	August 2014	August 2014
(date of Gateway determination		
Anticipated timeframe for the	N/A	
completion of required technical		
information		
Timeframe for government	N/A	
agency consultation (pre and post		
exhibition as required by		
Gateway determination)		
Commencement and completion	October 2014	November 2014
dates for public exhibition		
Dates for public hearing (if		November 2014
required)		
Timeframe for consideration of	December 2014	February 2015
public submissions		
Report to Council post exhibition	February 2015	March 2015
Amendments to Planning	March 2015	April 2015
Proposal post exhibition		, prii 2010
Date of submission to the	April 2015	April 2015
Department to finalise the LEP	, prii 2010	, pr 2010
Timeframe for Parliamentary	April 2015	April 2015
Counsel's Opinion and drafting of		·
LEP		

### Appendix I Draft Land Use Tables

**Note:** Text identified in red are the proposed Council changes Text identified in blue is taken from the Standard Instrument LEP and cannot be altered or is new text proposed by Council (for example: Objectives of the zone)

### Zone R2 Low Density Residential

### I Objectives of zone

- To provide for the housing needs of the community within a low density residential environment.
- To enable other land uses that provide facilities or services to meet the day to day needs of residents.

### 2 Permitted without consent

Home occupations

### **3** Permitted with consent

Bed and breakfast accommodation; Boarding houses; Car parks; Child care centres; Community facilities; Dual occupancies (attached); Dwelling houses; Environmental protection works; Flood mitigation works; Group homes; Health consulting rooms; Hospitals; Places of public worship; Public administration buildings; Recreation areas; Residential care facilities; Respite day care centres; Roads; Semi-detached dwellings; Seniors housing

### 4 Prohibited

### Zone R3 Medium Density Residential

### I Objectives of zone

- To provide for the housing needs of the community within a medium density residential environment.
- To provide a variety of housing types within a medium density residential environment.
- To enable other land uses that provide facilities or services to meet the day to day needs of residents.

### 2 Permitted without consent

Nil

### **3** Permitted with consent

Attached dwellings; Bed and breakfast accommodation; Boarding houses; Car parks; Child care centres; Community facilities; Dual occupancies <del>(attached);</del> Dwelling houses; Environmental protection works; Flood mitigation works; Group homes; Hotel or motel accommodation; Multi dwelling housing; Neighbourhood shops; Places of public worship; Public administration buildings; Recreation areas; Residential flat buildings; Respite day care centres; Roads; Semi-detached dwellings; Seniors housing

### 4 Prohibited

### Zone R4 High Density Residential

### **Direction.**

The following must be included as either "Permitted without consent" or "Permitted with consent" for this zone:

### Roads

### **I** Objectives of zone

- To provide for the housing needs of the community within a high density residential environment.
- To provide a variety of housing types within a high density residential environment.
- To enable other land uses that provide facilities or services to meet the day to day needs of residents.

### 2 Permitted without consent

Home occupations

### **3 Permitted with consent**

Attached dwellings; Boarding houses; Car parks; Child care centres; Community facilities; Exhibition homes; Flood mitigation works; Group homes; Home based child care; Home businesses; Multi-dwelling housing; Neighbourhood shops; Places of public worship; Public administration buildings; Recreation areas; Residential flat buildings; Respite day care centres; Roads; Shop top housing; Tourist and visitor accommodation

### 4 Prohibited

### Zone BI Neighbourhood Centre

### I Objectives of zone

- To provide a range of small-scale retail, business and community uses that serve the needs of people who live or work in the surrounding neighbourhood.
- To allow residential development that contributes to the social vitality of the neighbourhood centre and does not detract from the business function of the zone.

### 2 Permitted without consent

Nil

### **3** Permitted with consent

Boarding houses; Business premises; Child care centres; Community facilities; Medical centres; Neighbourhood shops; Respite day care centres; Roads; Shop top housing; Any other development not specified in item 2 or 4

### 4 Prohibited

Amusement centres; Caravan parks; Eco-tourist facilities; Electricity generating works; General industries; Heavy industrial storage establishments; Heavy industries; Helipads; Heliports; Home occupations (sex services); Resource recovery facilities; Sex services premises; Transport depots; Vehicle body repair workshops; Vehicle sales or hire premises; Warehouse or distribution centres; Waste disposal facilities

### Zone B2 Local Centre

### I Objectives of zone

- To provide a range of retail, business, entertainment and community uses that serve the needs of people who live in, work in and visit the local area.
- To encourage employment opportunities in accessible locations.
- To maximise public transport patronage and encourage walking and cycling.

### 2 Permitted without consent

Nil

### **3** Permitted with consent

Boarding houses; Child care centres; Commercial premises; Community facilities; Educational establishments; Entertainment facilities; Function centres; Information and education facilities; Medical centres; Passenger transport facilities; Recreation facilities (indoor); Registered clubs; Respite day care centres; Restricted premises; Roads; Service stations; Shop top housing; Tourist and visitor accommodation; Any other development not specified in item 2 or 4

### 4 Prohibited

Amusement centres; Caravan parks; Eco-tourist facilities; Electricity generating works; General industries; Heavy industrial storage establishments; Heavy industries; Helipads; Heliports; Home occupations (sex services); Resource recovery facilities; Sex services premises; Transport depots; Vehicle body repair workshops; Warehouse or distribution centres; Waste disposal facilities

### Zone B4 Mixed Use

### I Objectives of zone

- To provide a mixture of compatible land uses.
- To integrate suitable business, office, residential, retail and other development in accessible locations so as to maximise public transport patronage and encourage walking and cycling.
- To encourage development that contributes to economic growth and employment opportunities.
- To encourage development that contributes to an active, vibrant and sustainable town centre.
- To provide opportunities for residential development, where appropriate.

### 2 Permitted without consent

Nil

### **3** Permitted with consent

Boarding houses; Child care centres; Commercial premises; Community facilities; Educational establishments; Entertainment facilities; Function centres; Hotel or motel accommodation; Information and education facilities; Medical centres; Passenger transport facilities; Recreation facilities (indoor); Registered clubs; Respite day care centres; Restricted premises; Seniors housing; Shop top housing; Any other development not specified in item 2 or 4

### 4 Prohibited

Caravan parks; Dwelling houses; Eco-tourist facilities; Electricity generating works; General industries; Heavy industrial storage establishments; Heavy industries; Home occupations (sex services); Resource recovery facilities; Secondary dwellings; Transport depots; Vehicle body repair workshops; Warehouse or distribution centres; Waste disposal facilities

### Zone B6 Enterprise Corridor

### **Direction I.**

The following must be included as either "Permitted without consent" or "Permitted with consent" for this zone:

Roads

### **Direction 2.**

The following objective must be included if any type of residential accommodation is permitted in this zone:

• To provide for residential uses, but only as part of a mixed use development.

### **I** Objectives of zone

- To promote businesses along main roads and to encourage a mix of compatible uses.
- To provide a range of employment uses (including business, office, retail and light industrial uses).
- To maintain the economic strength of centres by limiting retailing activity.
- To provide for residential uses, but only as part of a mixed use development.

### 2 Permitted without consent

### Home occupations

### **3 Permitted with consent**

Amusement centres; Animal boarding or training establishments; Bulky goods premises; Business premises; Child care centres; Community facilities; Entertainment facilities; Function centres; Garden centres; Hardware and building supplies; Hotel or motel accommodation; Kiosks; Landscaping material supplies; Light industries; Markets; Neighbourhood shops; Office premises; Passenger transport facilities; Plant nurseries; Registered clubs; Restaurants or cafes; Roads; Service station; Shop top housing; Tourist and visitor accommodation; Vehicle sales or hire premises; Veterinary hospital; Warehouse or distribution centres; Wholesale supplies; Any other development not specified in item 2 or 4.

### 4 Prohibited

Agriculture; Air transport facilities; Airstrips; Biosolids treatment facilities; Boat building and repair facilities; Boat launching ramps; Boat sheds; Camping grounds; Caravan parks; Cellar door premises Cemeteries; Charter and tourism boating facilities; Correctional centres; Crematoria; Depots; Eco-tourist facilities; Electricity generating works; Environmental facilities; Exhibition homes; Exhibition villages; Extractive industries; Farm buildings; Food and drink premises; Forestry; Freight transport facilities; Heavy industrial storage establishments; Helipads; Highway service centres; Home occupations (sex services); Industries; Industrial retail outlet; Jetties; Marinas; Mooring pens; Moorings; Open cut mining; Recreation facilities (major); Recreation facilities (outdoor); Residential accommodation; Resource recovery facilities; Restricted premises; Retail premises; Rural industries; Sewage treatment plants; Sex services premises; Signage; Transport depots; Truck depots; Vehicle body repair workshops; Waste disposal facilities; Water recreation structures; Water recycling facilities; Water storage facilities; Water treatment facilities; Water supply systems; Wharf or boating facilities

### Zone IN2 Light Industrial

### I Objectives of zone

- To provide a wide range of light industrial, warehouse and related land uses.
- To encourage employment opportunities and to support the viability of centres.
- To minimise any adverse effect of industry on other land uses.
- To enable other land uses that provide facilities or services to meet the day to day needs of workers in the area.
- To support and protect industrial land for industrial uses.
- To support and encourage a range of local services that provide for the needs of the local community.

### 2 Permitted without consent

Nil

### **3** Permitted with consent

Depots; Industrial training facilities; Light industries; Neighbourhood shops; Roads; Warehouse or distribution centres; Any other development not specified in item 2 or 4

### 4 Prohibited

Amusement centres; Child care centres; Eco-tourist facilities; Educational establishments; Electricity generating works; Function centres; General industries; Heavy industrial storage establishments; Heavy industries; Home-based child care; Home businesses; Home occupations; Home occupations (sex services); Hospitals; Kiosks; Pubs; Residential accommodation; Respite day care centres; Shops; Tourist and visitor accommodation

### Zone SP2 Infrastructure

### I Objectives of zone

- To provide for infrastructure and related uses.
- To prevent development that is not compatible with or that may detract from the provision of infrastructure.

### 2 Permitted without consent

Nil

### **3** Permitted with consent

Car parks; Child care centres; Commercial premises; Community facilities; Depots; Environmental facilities; Environmental protection works; Markets; Places of public worship; Public administration buildings; Recreation areas; Respite day care centres; Roads; Signage; The purpose shown on the <u>Land Zoning Map</u>, including any development that is ordinarily incidental or ancillary to development for that purpose

### 4 Prohibited

### Zone REI Public Recreation

### I Objectives of zone

- To enable land to be used for public open space or recreational purposes.
- To provide a range of recreational settings and activities and compatible land uses.
- To protect and enhance the natural environment for recreational purposes.

### 2 Permitted without consent

Building identification signs; Business identification signs; Environmental protection works

### 3 Permitted with consent

Boat launching ramps; Car parks; Child care centres; Community facilities; Emergency services facilities; Environmental facilities; Flood mitigation works; Information and education facilities; Jetties; Kiosks; Markets; Recreation areas; Recreation facilities (indoor); Recreation facilities (major); Recreation facilities (outdoor); Registered club; Respite day care centres; Restaurants or cafes; Roads; Signage; Water recreation structures

### 4 Prohibited

### Zone RE2 Private Recreation

### I Objectives of zone

To enable land to be used for private open space or recreational purposes.
 To provide a range of recreational settings and activities and compatible land uses.
 To protect and enhance the natural environment for recreational purposes.

### **2 Permitted without consent**

Environmental protection works

### **3 Permitted with consent**

Building identification signs; Business identification signs; Camping grounds; Carparks; Community facilities; Environmental facilities; Kiosks; Recreation areas; Recreation facilities (indoor); Recreation facilities (outdoor); Registered clubs; Restaurants or cafes; Roads; Tourist and visitor accommodation

### 4 Prohibited

Any development not specified in item 2 or 3

### **Zone E4 Environmental Living**

### **I Objectives of zone**

- To provide for low-impact residential development in areas with special ecological, scientific or aesthetic values.
- To ensure that residential development does not have an adverse effect on those values.

### **2 Permitted without consent**

Environmental protection works; Home occupations

### **3 Permitted with consent**

Bed and breakfast accommodation; Boat sheds; Car parks; Child care centres; Community facilities; Dwelling houses; Educational establishments; Flood mitigation works; Hospitals; Jetties; Places of public worship; Public administration buildings; Recreation areas; Residential care facilities; Respite day care centres; Roads; Secondary dwellings; Semi-detached dwellings

### 4 Prohibited

Industries; Service stations; Warehouse or distribution centres; Any other development not specified in item 2 or 3

### Zone E2 Environmental Conservation

### **Direction.**

The following must be included as either "Permitted without consent" or "Permitted with consent" for this zone:

Environmental protection works

### I Objectives of zone

- To protect, manage and restore areas of high ecological, scientific, cultural or aesthetic values.
- To prevent development that could destroy, damage or otherwise have an adverse effect on those values.

### 2 Permitted without consent

Environmental protection works

### **3 Permitted with consent**

Environmental facilities; Flood mitigation works; Information and education facilities; Jetties; Roads

### **4 Prohibited**

Business premises; Hotel or motel accommodation; Industries; Multi dwelling housing; Recreation facilities (major); Residential flat buildings; Restricted premises; Retail premises; Seniors housing; Service stations; Warehouse or distribution centres; Any other development not specified in item 2 or 3

### Zone W2 Recreational Waterways

### I Objectives of zone

- To protect the ecological, scenic and recreation values of recreational waterways.
- To allow for water-based recreation and related uses.
- To provide for sustainable fishing industries and recreational fishing.

### 2 Permitted without consent

Nil

### **3** Permitted with consent

Aquaculture; Boat launching ramps; Boat sheds; Environmental facilities; Environmental protection works; Jetties; Kiosks; Marinas; Moorings; Roads; Water recreation structures

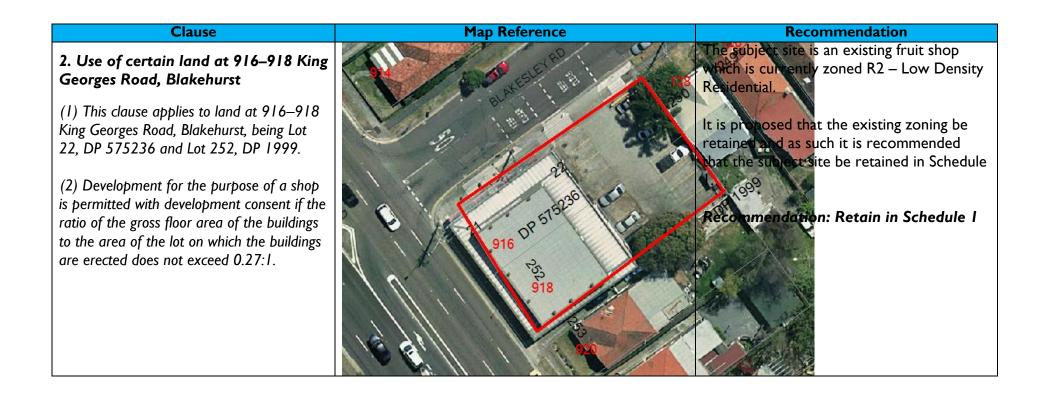
### 4 Prohibited

Industries; Multi dwelling housing; Residential flat buildings; Seniors housing; Warehouse or distribution centres; Any other development not specified in item 2 or 3

### APPENDIX 2 – REVIEW OF SCHEDULE I– ADDITIONAL PERMITTED USES

Schedule I, Clauses I – 15 (Refer to Section 2.2.1)

Clause	Map Reference	Recommendation
I. Use of certain land at 36 Bunyala Street, Blakehurst		The subject site is currently used as a motel and is zoned R2 – Low Density Residential.
This clause applies to land at 36 Bunyala Street, Blakehurst, being Lot 4, DP 516331.		Submission made to consider rezoning of the site from R2 – Low Density to R3 – Medium Density Residential
Development for the purpose of hotel or motel accommodation is permitted with development consent.		The subject site is in close proximity to the Blakehurst Commercial Centre and is well serviced by public transport
		The Housing Strategy recommends rezoning of the subject site to R3 and Hotel/motel accommodation is a permitted use in the R3 zone.
		Recommendation: Remove property from Schedule I





### **Map Reference** Clause Recommendation The subject sites are bounded by an 4 Use of certain land at 47, 47A, 47B, existing Ra- Medium Density Residential 47C, 47D and 47E Terry Street, east and open space to the zone to Blakehurst west. (1) This clause applies to land at 47, 47A, The requirements within the Schedule 47B, 47C, 47D and 47E Terry Street, permit the sites to be redeveloped for Blakehurst, being Lots 2–7, DP 30809. multi-dwelling housing. (2) Development for the purpose of multi The Housing Strategy recommends dwelling housing is permitted with rezoning of the subject site to R3. Multidevelopment consent if the development dwelling housing is a permitted use in the includes the consolidation of 6 lots to create 33 I lot. Recommendation: Remove property from Schedule I

### Map Reference Clause Recommendation ential zone is 5 Use of certain land at 59, 59A and tained for these sites 59B Terry Street, Blakehurst that they will be site have recently been (1) This clause applies to land at 59, 59A new substantial dwelling and 59B Terry Street, Blakehurst, being Lots kely that they will be 1-3, DP 522109. (2) Development for the purpose of multi mmend property Rem dwelling housing is permitted with Schedule development consent if the development includes the consolidation of 3 lots to create l lot. ERRYST

### Clause

### 6 Use of certain land at 63–67 Terry Street, Blakehurst

(1) This clause applies to land at 63–67 Terry Street, Blakehurst, being Lots 1–3, DP 362520.

(2) Development for the purpose of multi dwelling housing is permitted with development consent if the development includes the consolidation of 3 lots to create 1 lot.

### 7 Use of certain land at 71–73 Jubilee Avenue, Carlton

(1) This clause applies to land at 71–73 Jubilee Avenue, Carlton, being part of Lots 10 and 11, DP 625850.

(2) Development for the purpose of vehicle sales or hire premises is permitted with development consent.

## Map ReferenceRecommendationImage: Proposed of the second of the second



The subject site is currently a vacant car and is being utilised for the sale of vintage and antique furniture/items. The subject site is currently zoned R2 – Low Density Residential.

The Housing Strategy recommends recording of the subject site to B6 – Enterprise Corridor. The existing Schedule Luse of vehicle sales or hire premises will be perpristed in the zone, along with other commercial type/bulky goods uses.

Recommendation: Remove the subject sites from Schedule I

### Map Reference Clause Recommendation The subject sites are currently zoned R3 – 8 Use of certain land at 2-4 Short Medium Density Residential. Street, Kogarah ce with the ISEPP, a health (1) This clause applies to land at 2–4 Short ity may be permitted with Street, Kogarah, being Lot 1, DP 999803 onsent on land in a prescribed zone. The and Lot 1, DP 196315. ISEPPindentifies the R3 zone as a prescribed zone and as such the use is permitted in the (2) Development for the purpose of health C Lizone. services facilities is permitted with development consent. Accordingly, the provisions are redundant and it is recommended that the subject sites be removed from Schedule I. Recommendation: Remove the subject cites from Schedule 1.

### Clause

### 9 Use of certain land at 66 Letitia Street, Oatley

(1) This clause applies to land at 66 Letitia Street, Oatley, being part of Lot 12, Section I, DP 2150.

(2) Development for the purpose of recreation facilities (outdoor) is permitted with development consent.

### Map Reference

### Recommendation

The subject site is zoned R2 – Low Density Residential and has a tennis court in the rear yard which may have previously been used for commercial purposes

Under KLEP 198, the site was identified as a commercial tennis court and in the conversion to the SILEP the subject site was incorporated into the Schedule as a recreation facility (outdoor). It is unknown whether the subject site is still being utilised as a commercial tennis court.

The use is a prohibited use in the R2 – Low Density zone and there is no evidence to suggest that the tennis court is currently being used for commercial purposes. It is recommended that the subject site be removed from the Schedule.

Recommendation: Remove property from Schedule 1

### Map Reference Clause Recommendation The subject sites are currently zoned R2 – 10 Use of certain land at 11, 11A, 11B Low Density Residential. and 15 Wonoona Parade East and 5A Ada Street, Oatley The requirements within the Schedule permit the sites to be redeveloped for (1) This clause applies to land at 11, 11A, multi-dwelling housing. IIB and 15 Wonoona Parade East and 5A Ada Street, Oatley, being Lots I and 2, DP The Housing Strategy recommends 1004995, Lots A and B, DP 310662 and rezoning of the subject site to R3. Multi-Lot 11, Section G, DP 2150. dwelling housing is a permitted use in the R3 zone. (2) Development for the purpose of multi dwelling housing is permitted with **Recommendation: Remove properties** development consent if the development from Schedule I includes the consolidation of 5 lots to create I lot.

### Clause

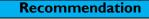
### II Use of certain land at 3 and 3A Torwood Street and I2 Dalkeith Street, Sans Souci

(1) This clause applies to land at 3 and 3A Torwood Street and 12 Dalkeith Street, Sans Souci, being Lots 1–3, DP 21753.

(2) Development for the purpose of multi dwelling housing is permitted with development consent if the development includes the consolidation of 3 lots to create 1 lot.

### Map Reference

PYOSSIS A



The subject sites are currently zoned R2 – Low Density Residential.

No 12 Dalkeith Street is a heritage listed property and is unlikely to be redeveloped. Nos 3A is a substantial dwelling which appears to have been recently renovated.

It is unlikely that these sites will be consolidated and redeveloped for multidwelling housing. It is recommended that the sites be removed from Schedule 1.

Recommendation: Remove properties from Schedule 1.

Clause	Map Reference	Recommendation
12 Use of certain land at 7 Greenacre Road, South Hurstville		The subject site is bounded by an existing R3 – Medium Density Residential zone.
(1) This clause applies to land at 7 Greenacre Road, South Hurstville, being Lot		The requirements within the Schedule permit the sites to be redeveloped for multi-dwelling housing.
4, DP 662882. (2) Development for the purpose of multi dwelling housing is permitted with development consent		The Housing Strategy recommends rezoning of the subject site to R3. Multi- dwelling housing is a permitted use in the R3 zone.
		Recommendation: Remove property from Schedule 1
13 Use of certain land at 16A, 18 and 18A Rickard Road, South Hurstville	RICKARD RD	The subject sites are bounded by an existing R3 – Medium Density Residential zone.
(1) This clause applies to land at 16A, 18 and 18A Rickard Road, South Hurstville, being Lot 72, DP 236239 and Lots 1 and 2, DP 524246.		The requirements within the Schedule permit the sites to be redeveloped for multi-dwelling housing.
(2) Development for the purpose of multi dwelling housing is permitted with development consent if the development includes the consolidation of 3 lots to create 1 lot.		The Housing Strategy recommends rezoning of the subject sites to R3. Multi- dwelling housing is a permitted use in the R3 zone.

Clause	Map Reference	Recommendation
		Recommendation: Remove property from Schedule 1
14 Use of certain land at 12–16 The Mall and 53 Tavistock Road, South Hurstville		The subject sites are bounded by an existing R3 – Medium Density Residential zone.
(1) This clause applies to land at 12–16 The Mall and 53 Tavistock Road, South Hurstville, being Lots A–D, DP 350898.	The second secon	The requirements within the Schedule permit the sites to be redeveloped for multi-dwelling housing.
(2) Development for the purpose of multi dwelling housing is permitted with development consent if the development includes the consolidation of 4 lots to create		The Housing Strategy recommends rezoning of the subject sites to R3. Multi- dwelling housing is a permitted use in the R3 zone.
l lot.		Recommendation: Remove property from Schedule I

### Clause

## 15 Use of certain land at 1–3 William Street, South Hurstville

(1) This clause applies to land at 1-3 William Street, South Hurstville, being Lots 56 and 57, DP 6862.

(2) Development for the purpose of multi dwelling housing is permitted with development consent if the development includes the consolidation of 2 lots to create 1 lot.

(3) Development consent must not be granted under subclause (2) if the carrying out of the proposed development would, in the opinion of the consent authority, restrict the potential for residential accommodation on any lot adjoining the consolidated lot.

# <image>

### Recommendation

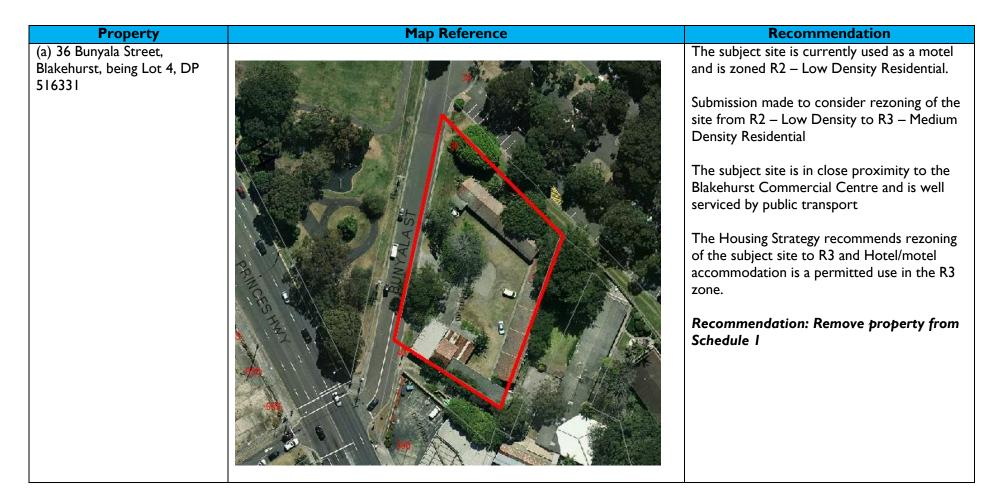
The subject sites are bounded by an existing R3 – Medium Density Residential zone.


The requirements within the Schedule permit the sites to be redeveloped for multi-dwelling housing.

The Housing Strategy recommends rezoning of the subject sites to R3. Multidwelling housing is a permitted use in the R3 zone.

Recommendation: Remove properties from Schedule 1

### Schedule I, Clause I7 (Refer to Section 2.5.3)

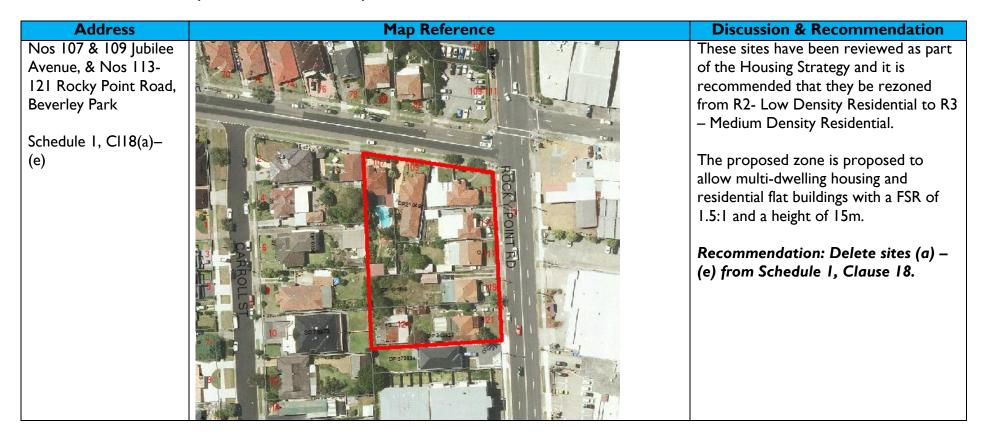




Property	Map Reference	Recommendation
Property (c) 69 Homedale Crescent, Connells Point, being Lot 213, DP 635022	<image/>	RecommendationThere is a significant, relatively new dwelling on the subject site, which is adjoined by townhouses on either side of the property soundary. The subject site is approximately 930 m2 and would allow redevelopment for a dual occupancy development.It is considered that the current value of the property and dwelling would negate the recevelopment of the site for multi-dwelling how sing (townhouses)Remove property from scient I

Property	Map Reference	Recommendation
(d) 56 The Boulevarde, Sans Souci, being Lot I, DP 326110		The subject site is currently zoned R2 – Low Density Residential and adjoins a R3 – dium Density zone.
	ST 52550	The Housing Strategy recommends rezoning of the subject site to R3 and multi-dwelling commodation is a permitted use in the R3 zone.
	DP 26710	Recommendation: Remove property from

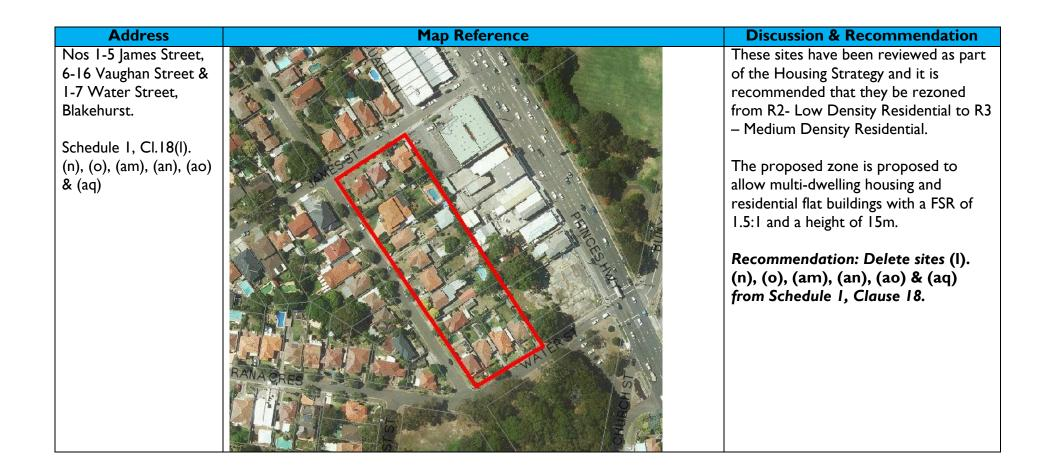
### Schedule I, Clause 18 (Refer to Section 2.5.4)







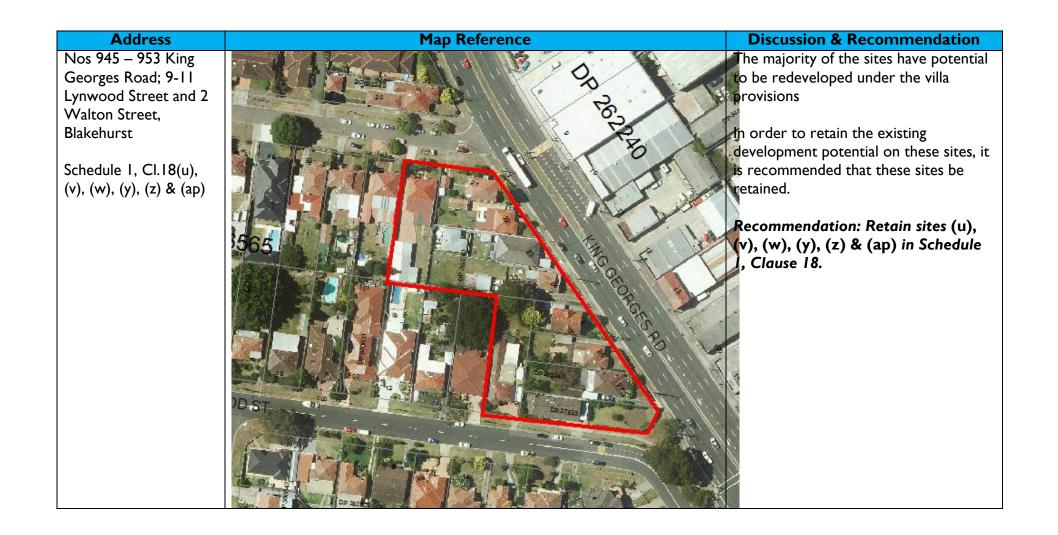
Address	Map Reference	Discussion & Recommendation
Nos 1-3 Heath Road & 22-22A Terry Street, Blakehurst Schedule I, CI18(j), (k), (af) & (ag)		No 22 Terry Street has a relatively new two storey dwelling and it is considered unlikely to redevelop under the current villa provisions. No 22A Terry Street and No I Heath Road could not be redeveloped without consolidation with an adjoining site. It is considered that this is unlikely to occur. No 3 Heath Road is large enough to meet the proposed dual occupancy requirements and as such has development potential as an individual site. As it is unlikely that any of these sites will be redeveloped under the villa provisions, it is recommended that they be deleted from Schedule 1. <b>Recommendation: Delete sites (j), (k), (af) &amp; (ag) from Schedule 1, Clause 18.</b>



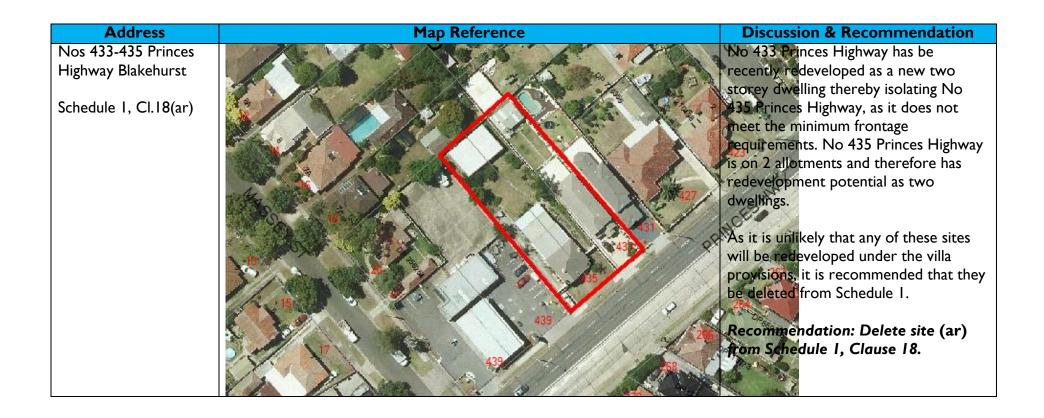


Address	Map Reference	Discussion & Recommendation
Nos 913- 919 King Georges Road & 24 – 30 Terry Street, Blakehurst Schedule1, Cl.18(q),		The majority of the sites have potential to be redeveloped under the villa provisions, with the exception of No 30 Terry Street, which adjoins a relatively new attached dual occupancy development.
(r), (s), (ah), (ai), & (aj)		In order to retain the existing development potential on these sites, it is recommended that these sites be retained.
		Recommendation: Retain sites (q), (r), (s), (ah), (ai), & (aj) in Schedule I, Clause 18.

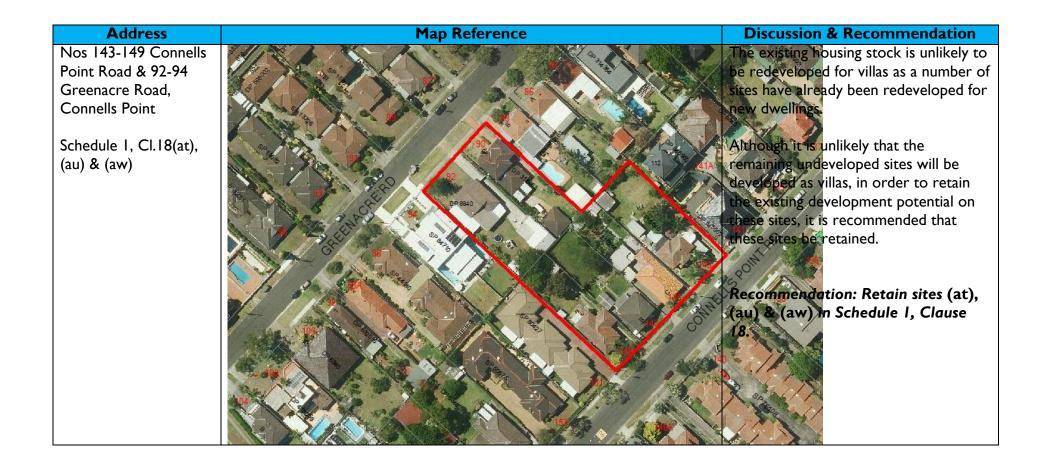
Address	Map Reference	Discussion & Recommendation
Nos 36 – 46 Terry Street, Blakehurst		The majority of the sites have potential to be redeveloped under the villa
Schedule1, CI18(ai) & (ak)		provisions In order to retain the existing development potential on these sites, it is recommended that these sites be retained. <b>Recommendation: Retain sites (ai) &amp;</b> (ak) in Schedule 1, Clause 18







Address	Map Reference	Discussion & Recommendation
Nos 314-316 Princes		These sites have been reviewed as part
Highway, Carss Park	A PATIAL PARA AND AN ANY ANY	of the Housing Strategy and it is
		recommended that they be rezoned
		from R2- Low Density Residential to R3
Schedule 1, Cl.18(as)		edium Density Residential.
	The E LANGE MARKEN STATE	The supercondition is supercondition
		The proposed zone is proposed to allow multi-dwelling housing and
		residential flat buildings with a FSR of
	A A A A A A A A A A A A A A A A A A A	1.1 and a height of 12m.
	M-4 P	0
		Recommendation: Delete sites (as)
		from Schedule I, Clause 18.
	5	
	A DEPENSE AND A	
	A state of the sta	N.





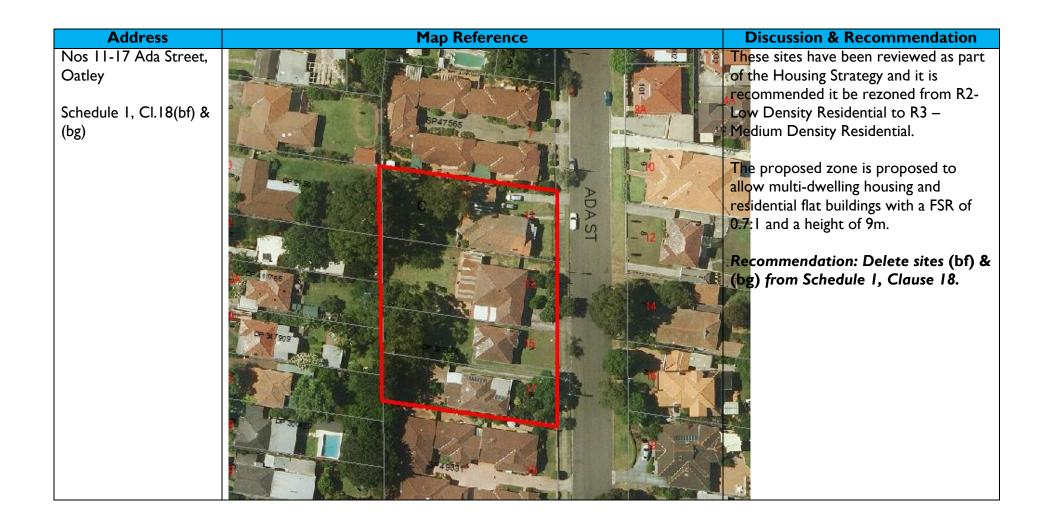




Address	Map Reference	Discussion & Recommendation
No 61 Park Road,		This site has been reviewed as part of
Kogarah Bay		the Housing Strategy and it is
	STATISTICS STATISTICS	recommended it be rezoned from R2-
Schedule I, Cl.18(bc)		Low Density Residential to B2 – Local
		Centre.
		The proposed zone is proposed to
		allow multi-dwelling housing and
		residential flat buildings with a FSR of
		2.5:1 and a height of 21m.
		Recommendation: Delete site (bc)
		from Schedule I, Clause 18.
		4







Address	Map Reference	Discussion & Recommendation
No 23 Frederick Street, Oatley Schedule 1, Cl.18(bh)	FREDERICK ST	This site has been reviewed as part of the Housing Strategy and it is recommended it be rezoned from R2- Low Density Residential to R3 –
		Medium Density Residential. The proposed zone is proposed to
		allow multi-dwelling housing and residential flat buildings with a FSR of 0.7:1 and a height of 9m.
	P 344548	Recommendation: Delete sites (bh) from Schedule 1, Clause 18.
	DP 2150	

Address	Map Reference	Discussion & Recommendation
Nos I-5 Mimosa Street, Oatley Schedule I, Cl.18(bi)		The subject sites are older dwellings, with two (2) sites being in the same ownership. It is considered that the subject sites have the potential to be redeveloped under these provisions. In order to retain the existing development potential on these sites, it is recommended that these sites be retained. <b>Recommendation: Retain sites (bi) in Schedule 1, Clause 18.</b>

Address	Map Reference	Discussion & Recommendation
Nos 8-10 Rosa Street, Oatley Schedule I, Cl.18(bj)		These sites have been reviewed as part of the Housing Strategy and it is recommended it be rezoned from R2- tow Density Residential to R3 – Medium Density Residential.
	ROSA ST SP 47565	The proposed zone is proposed to allow multi-dwelling housing and residential flat buildings with a FSR of 0.7:1 and a height of 9m.
		Recommendation: Delete sites (bj) from Schedule 1, Clause 18.

Address	Map Reference	Discussion & Re
Nos 30 – 34 Rosa		These sites have be
Street & 38-42 Rosa		of the Housing Stra
Street, Oatley	FREDERICK	recommended it be
	PETTE NAME DE COMPANY AND	Low Density Reside
Schedule I, Cl.18 (bk)		Medium Density Re
& (bl)		
		The proposed zone
		allow multi-dwelling
		residential flat build
		0.7:1 and a height o
		Recommendation:
		& (bl) from Sched
	DP 37 2013	
	DP states	
	A State of the second s	
	SPAdag PRIDA 213 - Children 213	
	and the state where said the same " I do	
	and the second s	

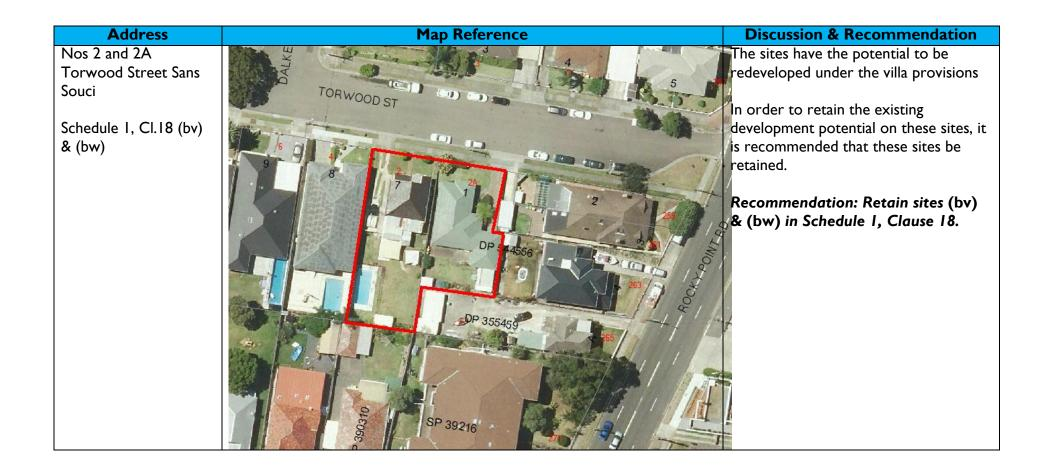
## ecommendation

en reviewed as part ategy and it is rezoned from R2ential to R3 – esidential.

is proposed to g housing and lings with a FSR of of 9m.

Delete sites (bk) lule I, Clause 18.

Address	Map Reference	Discussion & Recommendation
No I Dalkeith Street & 81-85 Ramsgate Road, Sans Souci	BANG	The existing housing stock is unlikely to be redeveloped for villas as a number of sites have already been redeveloped for new dwellings.
Schedule I, Cl.18 (bm) & (br)	RAMSGATE RD	Although it is unlikely that the remaining undeveloped sites will be developed as villas, in order to retain the existing development potential on these sites, it is recommended that these sites be retained. <b>Recommendation: Retain sites (bm)</b>
	Bo HEXTON DP 562099 2 a DP 82B175	& (br) in Schedule I, Clause 18.



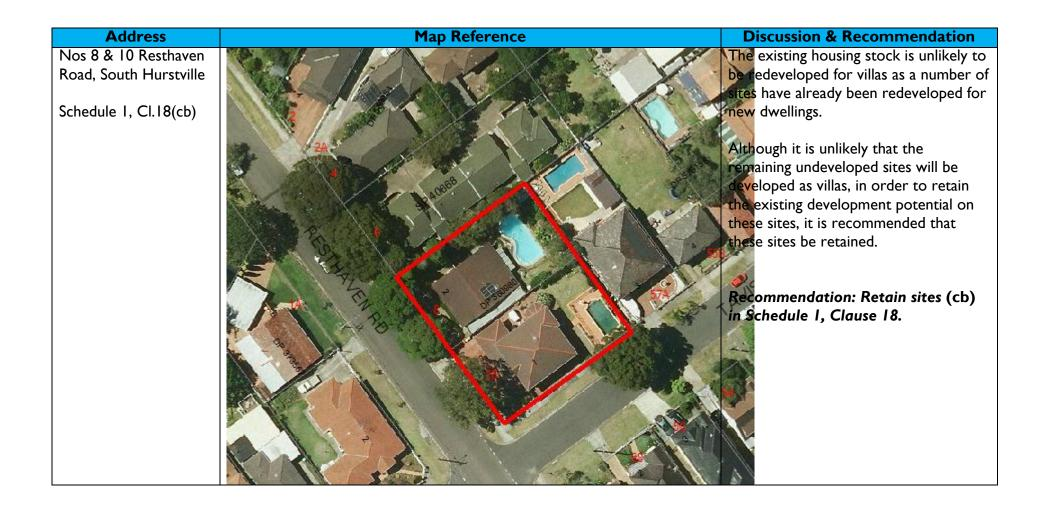
Address	Map Reference	Discussion & Recommendation
Nos 9-11 Endeavour		These sites have the potential to be
Street, Sans Souci	NAME TO STRATE TO	redeveloped under the villa provisions
Schedule I, Cl.18 (bn)		In order to retain the existing
	DP 350526	development potential on these sites, it
	300326 Barrier (	is recommended that these sites be
		retained.
	6245	Recommendation: Retain sites (bn)
		in Schedule 1, Clause 18.
	8 8 8	
	A A A A A A A A A A A A A A A A A A A	
	and a state of the	
	ENDEAVOUR ST	

	e sites have the potential to be
Souci Schedule I, Cl. 18(bo), (bp), (bq), (bt) & (bu)	veloped under the villa provisions der to retain the existing opment potential on these sites, it commended that these sites be

Address	Map Reference	Discussion & Recommendation
Nos 293-295 Rocky		These sites have the potential to be
Point Road, Sans Souci	DP 571110	redeveloped under the villa provisions
Schedule I, Cl.18 (bs)		horder to retain the existing
Schedule 1, Cl.16 (DS)		In order to retain the existing development potential on these sites, it
		is recommended that these sites be
		retained.
		1 F. 14
		Recommendation: Retain sites (bs)
		in Schedule I, Clause 18.
		2103
		TO TO
	33 1 4 1 4 1 4 1 4 1 4 1 4 1 4 1 4 1 4 1	
		1 the second second







Address	Map Reference	Discussion & Recommendation
Nos I-5 Rickard Road		These sites have been reviewed as part
& 4-6 William Street,		of the Horsing Strategy and it is
South Hurstville	WILLIAM	recommended it be rezoned from R2-
		Low Density Residential to R3 –
Schedule I, Cl.18(cc) &		Medium Density Residential.
(cd)		+ 822
		The proposed zone is proposed to allow multi-dwelling housing and
	ALKE AL AND - NO	residential flat buildings with a FSR of
		0.7:1 and a height of 9m.
	The second	Recommendation: Delete sites (cc)
		& (cd) from Schedule 1, Clause 18.
	ENDER THE TOULT IN REALIST	10
		14:000
		789 /91
		o 795
	1 ARD RD ARD RD	
	Alckn.	



## Schedule I, Clause I9 (Refer to Section 2.5.5)

Property	Map Reference	Recommendation
		only if the floor space ratio does not exceed 0.7:1
(b) 124 Princes Highway, Beverley Park, being Lot I, DP 814106		The subject site is currently zoned R2 – Low Density Residential and contains the St George Leagues Club. Although, it is unlikely that the subject site while redeveloped for multi-dwelling housing, it is considered appropriate that the site retain the current redevelopment potential of multi-dwelling housing, with the hought restricted to 9m and an FSR being permitted up to 0.70:1 Recommendation: Retain in Schedule I – Development for the purposes of multi- dwelling housing is permitted with development consent, but only if the floor space ratio does not exceed 0.7:1

Street, Blakehurst, being Lot 4, DP 516331 and is submiss the site Medium The sub-	Recommendation
The Hoof the accomponent of the	subject site is currently used as a motel s zoned R2 – Low Density Residential. ission made to consider rezoning of te from R2 – Low Density to R3 – um Density Residential subject site is in close proximity to the hurst Commercial Centre and is well ced by public transport Housing Strategy recommends rezoning e subject site to R3 and Hotel/motel nmodation is a permitted use in the R3



Property	Map Reference	Recommendation
(e) 26 Heath Road, Blakehurst, being Lot 45, DP 853686	<image/>	This site is owned by the Department of Housing is already developed for villas and as such it is unlikely to be redeveloped Recommendation: Remove from Clause 19, Schedule 1

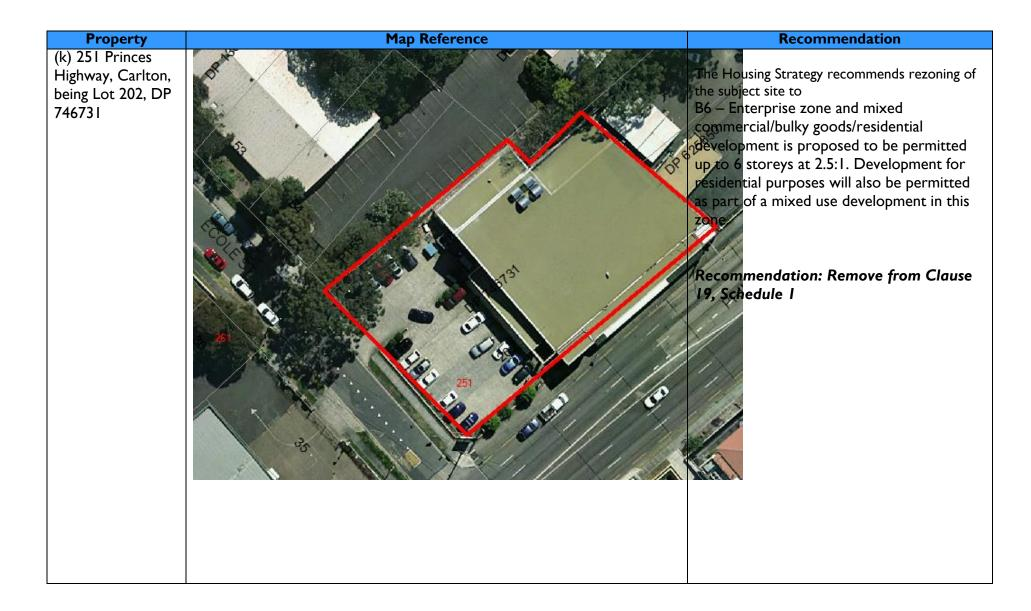
Property	Map Reference	Recommendation
(f) 394 Princes Highway, Blakehurst, being Lot I, DP 703471		The subject site is currently used as the Blakehurst Aged Care Facility. The subject site is in close proximity to the Blakehurst Commercial Centre and is well serviced by public transport The Housing Strategy recommends rezoning of the subject site to R3 and Hotel/motel accommodation is a permitted use in the R3 zone. <b>Recommendation: Remove from Clause</b> 19, Schedule 1
		<u>A2 - 56</u>

Property	Map Reference	Recommendation
(g) 408 Princes Highway, Blakehurst, being Lot D, DP 362178	P 10793	The subject site contains an older style single storey brick dwelling. It is considered that the site would have redevelopment potential, subject to vehicular access being granted from the Princes Highway. Onder the proposed changes to the LEP, the subject site would also have redevelopment potential for land subdivision and dual order anney development (attached).
		requiring 30% site coverage and 27m Fortage are not viable to promote redevelopment of the subject site.
		It is considered appropriate that the site retain the current redevelopment potential of multi-dwelling housing, with the height restricted to 9m and an FSR being permitted up to 0.70:1
		Retain in Schedule I - Development for the purposes of multi-dwelling housing is permitted with development consent, but only if the floor space ratio does not exceed 0.7:1

Property	Map Reference	Recommendation
(h) 699 Princes Highway, Blakehurst, being Lot 11, DP 617346,		<ul> <li>The subject site contains a dwelling house and currently has access via the Princes</li> <li>Metway. The subject property is currently on the market and it has been identified that ROM access exists via an access handle fronting Hatfield Street.</li> <li>Under the proposed changes to the LEP, the subject site would also have redevelopment potential for land subdivision and dual occurrincy development (attached).</li> <li>It is considered that the current provisions couring 30% site coverage and 27m rontage are not viable to promote redevelopment of the subject site.</li> <li>It is considered appropriate that the site retain the current redevelopment potential of multi-dwelling housing, with the height restricted to 9m and an FSR being permitted up to 0.70:1</li> <li>Retain in Schedule 1 - Development for the purposes of multi-dwelling housing is permitted with development consent, but only if the floor space ratio does not exceed 0.7:1</li> </ul>

Property	Map Reference	Recommendation
(i) 200 West Street, Blakehurst, being Lot I, Section 5, DP 7754,		<ul> <li>b) ject site contains a significant two dwelling house.</li> <li>c) is considered that multi-dwelling housing is of considered appropriate due to the constraints on the site.</li> <li>Under the proposed controls for dual occupancy, development for the purposes of dual occupancy (attached) will be permissible (subject to compliance with the flood affectation requirements.</li> <li>Subdivision of the land will also be permitted under the proposed subdivision requirements.</li> <li>Recommendation: Remove from Clause 19, Schedule 1</li> </ul>

Property	Map Reference	Recommendation
(j) 17 Planthurst Road, Carlton, being Lot 143, DP 2022	<image/>	<ul> <li>The subject site contains a single storey building which is being utilised as a place of worship. The site has access from Planthurst toad and is approximately 1640m2.</li> <li>Under the proposed changes to the LEP, the subject site would also have redevelopment potential for land subdivision and dual occupancy development (attached).</li> <li>Athough, it is unlikely that the subject site will be redeveloped for multi-dwelling housing, it is considered appropriate that the site retain the current redevelopment potential of multi-dwelling housing, with the height restricted to 9m and an FSR being permitted up to 0.70:1</li> <li>Recommendation: Retain in Schedule 1 - Development for the purposes of multi-dwelling housing is permitted with development consent, but only if the floor space ratio does not exceed 0.7:1</li> </ul>



Property Map Reference	Recommendation
(I) 14 Gnarbo Avenue, Carss Park, being Lot 145A, DP 396249	kecommendation he subject site contains a significant two dwelling with access via a 3m access andle he site is approximately 1650m2 and under the proposed provisions could be further and and potentially be redeveloped in dual occupancy development. I whikely that the site would be developed in accordance with these is and as such it is recommended the property be removed from Clause edule 1. Commendation: Remove from Clause Schedule 1

Property	Map Reference	Recommendation
(m) 52 Gnarbo Avenue, Carss Park, being Lot I 164, DP 866621	<image/>	<ul> <li>The subject site contains a significant two storey dwelling which takes up a significant portion of the site, adjacent to Carss Bush too kout.</li> <li>The site is approximately 1850m2 and under proposed provisions could be further divided and potentially be redeveloped dual occupancy development.</li> <li>Is unlikely that the site would be eveloped in accordance with these visions and as such it is recommended the property be removed from Clause Schedule 1.</li> <li>Commendation: Remove from Clause Schedule 1</li> </ul>

Property	Map Reference	Recommendation
(n) 137 Terry		This site is a significant development site
Street, Connells		which is currently underdeveloped. The site
Point, being Lot D,		frontage to Terry Street and then opens
DP 16990,		up to the rear of the site.
		site is approximately 2300m2.
		considered appropriate that the site
		retain the current redevelopment potential
		or multi-dwelling housing, with the height
		restricted to 9m and an FSR being permitted
		up to 0.70:1
		Retain in Schedule I - Development for
	Tenta	the purposes of multi-dwelling housing is
		permitted with development consent, but
		only if the floor space ratio does not
		exceed 0.7:1

Property	Map Reference	Recommendation
(o) 5 Denman		subject site contains a significant
Street, Hurstville,		elling which takes up a significant portion
being Lot 12, DP		<b>And the site</b> .
236321,		aita ia ana waximaataly 1700m2 and undan
		The site is approximately 1700m2 and under proposed provisions could be further
		divided and potentially be redeveloped
		for dual occupancy development.
		unlikely that the site would be
		redeveloped in accordance with these
		Provisions and as such it is recommended
		that the property be removed from Clause 19 Schedule 1.
		Schedule 1.
		Recommendation: Remove from Clause
		19, Schedule 1

Property	Map Reference	Recommendation
(p) 15 Greenbank Street, Hurstville, being Lot 16, DP 662877		The subject site is within the O'Briens Estate Heritage Conservation Area and the ting dwelling is identified as an Intrusive Item.
		The site is approximately 1700m2
		to considered appropriate that the site in the current redevelopment potential multi-dwelling housing, with the height cricted to 9m and an FSR being permitted up to 0.70:1
		Retain in Schedule I - Development for purposes of multi-dwelling housing is mitted with development consent, but y if the floor space ratio does not exceed 0.7:1

Property	Map Reference	Recommendation
(q) 27 Hurstville Road, Hurstville being Lot 31, DP666112		<ul> <li>The subject site currently contains a child care centre with access from Hurstville Road and is located adjacent to the old quarty.</li> <li>The site is approximately 1650m2.</li> <li>Under the proposed changes to the LEP, the subject site would also have redevelopment potential for land subdivision and dual occupancy development (attached).</li> <li>It is considered appropriate that the site retain the current redevelopment potential of multi-dwelling housing, with the height restricted to 9m and an FSR being permitted up to 0.70:1</li> <li>Retain in Schedule 1 - Development for the purposes of multi-dwelling housing is permitted with development consent, but only if the floor space ratio does not exceed 0.7:1</li> </ul>

Property	Map Reference	Recommendation
(r) 62 English Street, Kogarah being Lot I, DP810707		The subject site contains a relatively new two storey building. The building has a significant footprint and the existing development would be consistent with the requirements for multi-dwelling housing. It is considered that the subject site is unlikely to be redeveloped for multi- dwelling housing and as such it is recommended that the property be removed from Clause 19, Schedule 1.
		Recommendation: Remove from Clause 19, Schedule I

Property	Map Reference	Recommendation
(s)11 Hamer		The subject site contains a federation style
Street, Kogarah		single storey dwellings and Council has
Bay being Lot B,	A SAMA AND THE AND A SAME AND A SA	recently approved alterations and additions
DP340038		to the existing dwelling house.
		Se subject site is approximately 1630m2.
		Under the proposed changes to the LEP, the
		subject site would also have redevelopment
		potential for dual occupancy development
		(attached) and possibly land subdivision.
		1
	STATISTICS AND	It is considered appropriate that the site
		retain the current redevelopment potential
		of multi-dwelling housing, with the height
		restricted to 9m and an FSR being permitted
		up to 0.70:1
	h. I a state the line of the	
	A STREET STREET	
	DP a	<b>Retain in Schedule 1 - Development for</b>
		we purposes of multi-dwelling housing is
		rmitted with development consent, but
		only if the floor space ratio does not
	A A A A A A A A A A A A A A A A A A A	exceed 0.7:1

Property Map Referen	ce Recommendation
(t) 40 Oatley Parade, Oatley being Lot B, DP363683	The subject site contains a significant dwelling with access via a 3m access handle fronting Oatley Parade. The site abuts the railway line and is adjoined to the north by multi-dwelling housing (townhouses – SEPP5) The site is approximately 1515m2 and under the proposed provisions could be redeveloped for dual occupancy development this considered appropriate that the site retain the current redevelopment potential of multi-dwelling housing, with the height restricted to 9m and an FSR being permitted up to 0.70:1 Retain in Schedule 1 - Development for the purposes of multi-dwelling housing is permitted with development consent, but only if the floor space ratio does not exceed 0.7:1

Property	Map Reference	Recommendation
(u) 44 Oatley Parade, Oatley being Lot B, DP38	<image/>	The subject site contains a significant dwelling with access via a 3m access handle fronting Oatley Parade. The site abuts the railway line and is adjoined to the north by No 40 Oatley Parade, which is proposed to be included in Schedule 1 as an additional development site (multi-dwelling housing) The site is approximately 1510m2 and under the proposed provisions could be redeveloped for dual occupancy development. It is considered appropriate that the site retain the current redevelopment potential of multi-dwelling housing, with the height restricted to 9m and an FSR being permitted up to 0.70:1
		Retain in Schedule I - Development for the purposes of multi-dwelling housing is permitted with development consent, but only if the floor space ratio does not exceed 0.7:1

Property	Map Reference	Recommendation
(v) 54 Oatley Parade, Oatley being Lot B, DP382279	<image/>	The subject site contains a substantial dwelling with access via a 3m access handle fronting Oatley Parade. The site abuts the railway line and is adjoined to the south by multi-dwelling housing (townhouses – SEPP5) and to the east by a detached dual occupancy development The site is approximately 1580m2 and under the proposed provisions could be redeveloped for dual occupancy development. It is considered appropriate that the site retain the current redevelopment potential of multi-dwelling housing, with the height restricted to 9m and an FSR being permitted up to 0.70 Recommendation: Retain in Schedule I – Development for the purposes of multi-
		dwelling housing is permitted with development consent, but only if the
		floor space ratio does not

Property	Map Reference	Recommendation
(w)9 Belmont		The subject site is situated within the
Avenue, Penshurst		Penshurst Heritage Conservation Area and
being Lot 7,		is identified as a contributory item.
DPIII94	A REAL STREAM AND A REAL AND A RE	
		The subject site contains a significant two
		storey dwelling and in ground swimming
		Pool
		Accordingly, it is recommended that the
		property be removed from Clause 19,
		Schedule and the owners be notified in
		writing of Council's intention.
		and a second sec
		Recommendation: Remove from Clause
		19, Schedule 1
	A A A A A A A A A A A A A A A A A A A	LE LE
		KA FOR
	DEL DEL	2

Property	Map Reference	Recommendation
(x) 42 Dudley Street, Penshurst being Lot 90, DP		The subject site contains a dwelling house fronting the street and what appears to be a secondary dwelling to the rear of the block.
5885		The site is approximately 2000m2 and under the proposed provisions could be further subdivided and potentially be redeveloped for dual occupancy development.
		Although it is unlikely that the site would be redeveloped it is considered appropriate that the site retain the current redevelopment potential of multi-dwelling housing, with the height restricted to 9m and an FSR being permitted up to 0.70:1
		Recommendation: Retain in Schedule 1 - Development for the purposes of multi- dwelling housing is permitted with development consent, but only if the floor space ratio does not exceed 0.7:1



Property	Map Reference	Recommendation
		<ul> <li>These properties are in the same ownership appear to be landlocked, with no cular access from any adjoining street.</li> <li>These properties from any adjoining street.</li> <li>The properties are heavily vegetated have a major drainage easement ecting the properties, making it difficult to redevelop the properties for multidwelling housing.</li> <li>The propears that a boundary adjustment/land surdivision was undertaken in the late 1990s and since this time the properties fronting mg Georges Road have been sold, thereby noving access to these properties.</li> <li>For these reasons, it is considered that the subject sites are unlikely to be redeveloped tor multi-dwelling housing and as such it is recommended that the properties be noved from Clause 19, Schedule 1.</li> <li>To mmendation: Remove from Clause 19, Schedule 1</li> </ul>

Property	Map Reference	Recommendation
(aa) 24 Penshurst Avenue, Penshurst, being Lot 2, DP 320644		s site has specific DCP controls relating edevelopment as a multi-dwelling development.
320644		considered appropriate that the site of multi-dwelling housing, with the height ricted to 9m and an FSR being permitted to 0.70:1
		ommendation: Retain in Schedule I - evelopment for the purposes of multi- dwelling housing is permitted with development consent, but only if the floor space ratio does not exceed 0.7:1

# Appendix 3 – Amendments to Schedule 2 Exempt Development

#### Schedule 2 – Exempt Development

#### Advertising structures and signs—Zone REI Public Recreation

- (1) Must be associated with kiosks, refreshment rooms or any other approved commercial activity.
- (2) Must be designed to be viewed primarily from within the recreation area.
- (3) May include general commercial advertising not related to the use of the site.

#### Advertising structures and signs—inflatable promotional signs

- (1) Must be displayed only on the property where the promotion is to be held.
- (2) Must not be displayed for more than 7 consecutive days, more than 4 times a year or for a total of more than 28 days in any year, or later than 48 hours after the relevant promotion is finalised.
- (3) A contact telephone number for the owner of the sign must be displayed in a prominent location on or adjoining the sign.
- (4) The structure must not overhang any road.

#### Advertising structures and signs-newsagent placards

- (1) Must not exceed 0.6m in width.
- (2) Must have height of between 0.75m and 1m.
- (3) Must be contained in frames securely fixed to the facade of the premises.
- (4) Must not project more than 75mm from the building facade.
- (5) Must not project over windows.

#### Footpaths—display of goods

- (1) Must be associated with a lawfully established business.
- (2) Must comply with the Roads Act 1993 and the Local Government Act 1993.
- (3) Must not abut a classified road.
- (4) The display must be located so that the widths of travel to the public road from the exits of any premises remain clear of all obstructions.

#### Private markets, fairs or fetes

- (1) The Council must be notified of the private market, fair or fete 7 days prior to the event being undertaken.
- (2) The private market, fair or fete can only occur for a maximum period of 2 days (whether or not consecutive days) in any period of 12 months.

**Note:** Text identified in red are the proposed Council changes to existing wording. Text identified in <u>blue</u> is wording as proposed by Council and/or wording contained in the Standard Instrument LEP

### 4.1 Minimum subdivision lot size

- (1) The objectives of this clause are as follows:
  - (a) to promote the efficient use of land,
  - (b) to ensure that subdivision does not prevent the orderly development of land,
  - (c) to require adequate street frontages and dimensions for standard and battleaxe lots,
  - (d) to ensure that the intensity of development is appropriate to the land's environmental capability.
- (2) This clause applies to a subdivision of any land shown on the <u>Lot Size Map</u> that requires development consent and that is carried out after the commencement of this Plan.
- (3) The size of any lot resulting from a subdivision of land to which this clause applies is not to be less than the minimum size shown on the Lot Size Map in relation to that land.
- (4) This clause does not apply in relation to the subdivision of individual lots in a strata plan or community title scheme.
- (4A) For the purpose of calculating the size of a battle-axe lot, the area of the access handle is excluded.

# 4.1A Minimum lot sizes for dual occupancies, multi dwelling housing, residential flat buildings and seniors housing

- (1) The objective of this clause is to achieve planned residential density in certain zones.
- (2) Development consent may be granted to development on a lot in a zone shown in Column 2 of the Table to this clause for a purpose shown in Column 1 of the Table opposite that zone, if the area of the lot is equal to or greater than the area specified for that purpose and shown in Column 3 of the Table.

Column I	Column 2	Column 3
Dual occupancy (attached)	<del>Zone R2 Low Density</del> <del>Residential</del>	850 square metres
	Zone R3 Medium Density Residential	850 square metres
Multi dwelling housing	Zone R3 Medium Density Residential	800 square metres
Residential flat building	Zone R3 Medium Density Residential	1,000 square metres
Seniors housing	Zone R2 Low Density Residential	1,000 square metres
	Zone R3 Medium Density Residential	1,000 square metres

#### 4.1B Minimum lot sizes for dual occupancy

- (1) The objective of this clause is to provide for housing diversity and affordability in residential zones.
- (2) Development consent must not be granted to development for the purposes of a dual occupancy on a lot unless the lot is at least the minimum lot size shown on the <u>Minimum Lot Sizes for Dual Occupancy Development Map</u> in relation to that lot.
- (3) Despite subclause (2), development consent must not be granted to development for the purposes of a dual occupancy (detached) unless the lot has 2 road frontages and each dwelling has a frontage to a road.

### 4.1C Minimum subdivision lot size for dual occupancy development

- The objective of this clause is to ensure that dwellings on lots created by the subdivision of a dual occupancy development do not exceed the maximum permissible floor space ratio for the site.
- (2) Despite clauses 4.1 and 4.1B, development consent may be granted for the subdivision of land in Zone R2- Low Density Residential and Zone R3 – Medium Density Residential into lots of less than the minimum lot size shown on the Lot Size Map in relation to that land if:
  - (a) there is a dual occupancy on the land that was lawfully erected under an environmental planning instrument, and
  - (b) the lot size of each resulting lot will be at least 300 square metres, and
  - (c) the maximum floor space for development on the resulting lots does not exceed the floor space ratio shown for the land on the Floor Space Ratio Map.

#### 4.3 Height of buildings

- (1) The objectives of this clause are as follows:
  - (a) to establish the maximum height for buildings,

(b) to minimise the impact of overshadowing, visual impact, and loss of privacy on adjoining properties and open space areas.

(c) to provide appropriate scales and intensities of development through height controls.

(2) The height of a building on any land is not to exceed the maximum height shown for the land on the <u>Height of Buildings Map</u>.

#### 4.4 Floor space ratio

- (1) The objectives of this clause are as follows:
  - (a) to ensure the intensity of development is compatible with the desired future character and zone objectives for the land,
  - (b) to limit the bulk and scale of development.
- (2) The maximum floor space ratio for a building on any land is not to exceed the floor space ratio shown for the land on the <u>Floor Space Ratio Map</u>.

# 4.4A Exceptions to floor space ratio for residential accommodation in the R2 – Low Density Residential zone

- (1) The objectives of this clause are as follows:
  - (a) to ensure that the bulk and scale of development is compatible with the size of the allotment,
  - (b) to promote good residential amenity.
- (2) This clause applies to land zoned R2 Low Density Residential
- (3) Despite clause 4.4(2) the maximum floor space ratio for residential accommodation is not to exceed the floor space ratio applicable to the site area of the land on which the development is situated.

Site Area	Maximum Floor Space Ratio
<650 square metres	0.55:1
650- 800 square metres	[[[(lot area - 650) × 0.3] + 357.5]/lot area]: l
801-1000 square metres	[[[(lot area – 800) × 0.2]+402.5]/lot area]:1
1001-1500 square metres	[[[(lot area – 1000)×0.15]+442.5]/lot area]:1
>1500 square metres	[[(lot area – 1500)×0.1]+517.5]/lot area]:1.

(4) Despite clause 4.4A(3) the maximum floor space ratio for residential accommodation for land identified as Area I on the <u>Floor Space Ratio Map</u> is not to exceed 0.6:1.

# 4.5 Calculation of floor space ratio and site area [optional]

## (I) **Objectives**

- The objectives of this clause are as follows:
- (a) to define **floor space ratio**,
- (b) to set out rules for the calculation of the site area of development for the purpose of applying permitted floor space ratios, including rules to:
  - (i) prevent the inclusion in the site area of an area that has no significant development being carried out on it, and
  - (ii) prevent the inclusion in the site area of an area that has already been included as part of a site area to maximise floor space area in another building, and
  - (iii) require community land and public places to be dealt with separately.

## (2) Definition of "floor space ratio"

The *floor space ratio* of buildings on a site is the ratio of the gross floor area of all buildings within the site to the site area.

#### (3) Site area

In determining the site area of proposed development for the purpose of applying a floor space ratio, the **site area** is taken to be:

- (a) if the proposed development is to be carried out on only one lot, the area of that lot, or
- (b) if the proposed development is to be carried out on 2 or more lots, the area of any lot on which the development is proposed to be carried out that has at least one common boundary with another lot on which the development is being carried out.

In addition, subclauses (4)-(7) apply to the calculation of site area for the purposes of applying a floor space ratio to proposed development.

#### (4) Exclusions from site area

The following land must be excluded from the site area:

- (a) land on which the proposed development is prohibited, whether under this Plan or any other law,
- (b) community land or a public place (except as provided by subclause (7)).

#### (5) Strata subdivisions

The area of a lot that is wholly or partly on top of another or others in a strata subdivision is to be included in the calculation of the site area only to the extent that it does not overlap with another lot already included in the site area calculation.

## (6) Only significant development to be included

The site area for proposed development must not include a lot additional to a lot or lots on which the development is being carried out unless the proposed development includes significant development on that additional lot.

### (7) Certain public land to be separately considered

For the purpose of applying a floor space ratio to any proposed development on, above or below community land or a public place, the site area must only include an area that is on, above or below that community land or public place, and is occupied or physically affected by the proposed development, and may not include any other area on which the proposed development is to be carried out.

### (8) Existing buildings

The gross floor area of any existing or proposed buildings within the vertical projection (above or below ground) of the boundaries of a site is to be included in the calculation of the total floor space for the purposes of applying a floor space ratio, whether or not the proposed development relates to all of the buildings.

#### (9) Covenants to prevent "double dipping"

When development consent is granted to development on a site comprised of 2 or more lots, a condition of the consent may require a covenant to be registered that prevents the creation of floor area on a lot (the restricted lot) if the consent authority is satisfied that an equivalent quantity of floor area will be created on another lot only because the site included the restricted lot.

## (10) Covenants affect consolidated sites

lf:

- (a) a covenant of the kind referred to in subclause (9) applies to any land (*affected land*), and
- (b) proposed development relates to the affected land and other land that together comprise the site of the proposed development,

the maximum amount of floor area allowed on the other land by the floor space ratio fixed for the site by this Plan is reduced by the quantity of floor space area the covenant prevents being created on the affected land.

#### (II) **Definition**

In this clause, **public place** has the same meaning as it has in the <u>Local Government Act</u> <u>1993</u>.

#### 5.3 Development near zone boundaries

- (1) The objective of this clause is to provide flexibility where the investigation of a site and its surroundings reveals that a use allowed on the other side of a zone boundary would enable a more logical and appropriate development of the site and be compatible with the planning objectives and land uses for the adjoining zone.
- (2) This clause applies to so much of any land that is within the relevant distance of a boundary between any 2 zones. The relevant distance is 20 metres.
- (3) This clause does not apply to:
  - (a) land in Zone REI Public Recreation, Zone EI National Parks and Nature Reserves, Zone E2 Environmental Conservation, Zone E3 Environmental Management or Zone WI Natural Waterways, or
  - (a1) land in Zone R2 Low Density Residential, Zone R3 Medium Density Residential, Zone R4 High Density Residential, Zone B1 Neighbourhood Centre, Zone B2 Local Centre, Zone B4 Mixed Use, Zone B6 – Enterprise Corridor, Zone IN2 Light Industrial, Zone RE2 Private Recreation, Zone E4 Environmental Living or Zone W2 Recreational Waterways, or
  - (b) land within the coastal zone, or
  - (c) land proposed to be developed for the purpose of sex services or restricted premises.

**Note.** When this Plan was made it did not include Zone EI National Parks and Nature Reserves, Zone E2 Environmental Conservation, Zone E3 Environmental Management or Zone W1 Natural Waterways.

- (4) Despite the provisions of this Plan relating to the purposes for which development may be carried out, development consent may be granted to development of land to which this clause applies for any purpose that may be carried out in the adjoining zone, but only if the consent authority is satisfied that:
  - (a) the development is not inconsistent with the objectives for development in both zones, and
  - (b) the carrying out of the development is desirable due to compatible land use planning, infrastructure capacity and other planning principles relating to the efficient and timely development of land.
- (5) This clause does not prescribe a development standard that may be varied under this Plan.

## 5.6 Architectural roof features [optional]

- (1) The objectives of this clause are as follows:
  - (a) to create variety in the Kogarah skyline and urban environment,
  - (b) to encourage quality roof designs that contribute to the aesthetic and environmental design and performance of the building,
  - (c) to encourage integration of the design of the roof into the overall facade, building composition and desired contextual response,
  - (d) to promote architectural design excellence.
- (2) Development that includes an architectural roof feature that exceeds, or causes a building to exceed, the height limits set by clause 4.3 may be carried out, but only with development consent.
- (3) Development consent must not be granted to any such development unless the consent authority is satisfied that:
  - (a) the architectural roof feature:
    - (i) comprises a decorative element on the uppermost portion of a building, and
    - (ii) is not an advertising structure, and
    - (iii) does not include floor space area and is not reasonably capable of modification to include floor space area, and
    - (iv) will cause minimal overshadowing, and
  - (b) any building identification signage or equipment for servicing the building (such as plant, lift motor rooms, fire stairs and the like) contained in or supported by the roof feature is fully integrated into the design of the roof feature.

#### 6.7 Location of sex services premises

- (1) The objective of this clause is to restrict the location of sex services premises.
- (2) Development consent must not be granted for development for the purposes of sex services premises if the premises will be located:
  - (a) on land that adjoins, or that is separated only by a road from, land in any of the following zones:
    - (i) Zone E4 Environmental Living,
    - (i) Zone R2 Low Density Residential,
    - (ii) Zone R3 Medium Density Residential
    - (iii) Zone R4 High Density Residential, or
  - (b) on land that adjoins, or that is separated only by a road from, land that is within 50 metres (measured from the boundary of an allotment upon which the premises are proposed) from land in any of the following zones:
    - (i) Zone E4 Environmental Living,
    - (i) Zone R2 Low Density Residential,

- (ii) Zone R3 Medium Density Residential
- (iii) Zone R4 High Density Residential, or
- (c) on land that adjoins, or that is separated only by a road from, land that adjoins land used or partly used for residential purposes, or
- (d) on land that adjoins, or that is separated only by a road from, land used as a place of public worship or for community or school uses or hospital, or
- (e) on land that adjoins, or that is separated only by a road from, land in Zone REI Public Recreation or Zone E2 – Environmental Conservation.

In deciding whether to grant development consent to development for the purposes of sex services premises, the consent authority must consider the following:

- (a) the impact of the proposed development on land that is frequented by children or any land referred to in subclause (2),
- (b) whether the operation of the proposed development will be likely to cause a disturbance in the neighbourhood because of its size or the number of people working at the sex services premises,
- (c) whether the operation of the proposed development will be likely to cause a disturbance in the neighbourhood when taking into account other sex services premises operating in the neighbourhood involving similar hours of operation,
- (d) whether the operation of the proposed development will be likely to interfere with the amenity of the neighbourhood.

#### 6.8 Seniors housing: self-contained dwellings

- (1) The objective of this clause is to encourage seniors housing in the form of selfcontained dwellings so as to increase the supply and diversity of housing that meets the needs of seniors in the R2 – Low Density Residential zone.
- (2) For the purposes of this clause **Seniors** are any of the following:
  - (a) people aged 55 or more years,
  - (b) people who are resident at a facility at which residential care (within the meaning of the Aged Care Act 1997 of the Commonwealth) is provided,
  - (c) people who have been assessed as being eligible to occupy housing for aged persons provided by a social housing provider.
- (3) Council must not consent to a development application for seniors housing in the form of self-contained dwellings in Zone R2 Low Density Residential unless the proposed development complies with the standards specified below:
  - (a) **Site size**: The size of the site for a group of self-contained dwellings must be at least 1000m<sup>2</sup>;
  - (b) **Site frontage:** The site frontage must be at least 20 metres wide measured at the building line;

(3)

- (c) **Height:** The height of all buildings in the proposed development must be 8.5 metres or less;
- (d) **Density and scale:** The density and scale of the buildings when expressed as a floor space ratio is 0.5:1 or less;
- (e) **Parking:** A minimum of I car space is to be provided for each dwelling; and
- (f) The standards specified in Schedule 3 Standards applying to self-contained dwellings of the **State Environmental Planning Policy (Housing for Seniors or People with a Disability) 2004**
- (4) Despite clause 4.1 land on which development has been carried out under this clause may be subdivided with the consent of the consent authority.
- (4) A consent authority must not consent to a development application made pursuant to this Clause unless:
  - (a) a condition is imposed by the consent authority to the effect that only the kinds of people referred to in subclause (2) may occupy any accommodation to which the application relates, and
  - (b) the consent authority is satisfied that a restriction as to user will be registered against the title of the property on which development is to be carried out, in accordance with section 88E of the *Conveyancing Act 1919*, limiting the use of any accommodation to which the application relates to the kinds of people referred to in subclause (2).

#### 6.9 Development in Zone B6 – Enterprise Corridor

- The objectives of this clause is to provide for the viability of development in the Zone B6 Enterprise Corridor and to maintain opportunities for business and retail types that are suited to high exposure locations while ensuring that centres remain the focus for business and retail activity.
- (2) This clause applies to land in Zone B6 Enterprise Corridor.
- (3) Development consent must not be granted to the erection of a building on land in Zone B6 Enterprise Corridor unless the consent authority is satisfied that no more than 65% of the gross floor area of the building will be used as shop top housing.
- (4) Development consent must not be granted for development of a land use, other than shop top housing, that would result in an individual unit floor plate with a gross floor area of less than 500 square metres.

## Appendix 5 – Reclassification of Council owned land

# Proposed reclassification of Council owned land at No IA Stuart Crescent, Blakehurst (Lot 2, DP794233)

This is a 338m<sup>2</sup> parcel of land that is an isolated foreshore lot that was acquired by Council to form a Regional Open Space Corridor that included Ray Street Reserve and adjoining private lands under the County of Cumberland Plan (1951).

The NSW Government has since abandoned the acquisition of land along this section of the foreshore for the creation of a regional open space corridor in this location and as such the property is now an isolated parcel of land with no public access, other than from the water.

The adjoining sites, which are in private ownership were previously zoned 6(b) – Regional Open Space under Kogarah LEP 1998. After consultation with the Department of Planning (the acquisition authority for these sites), the 6(b) – Regional Open Space zoning was abandoned and the adjoining sites zoned E4 – Environmental Living in the Kogarah LEP 2012.

The parcel is landlocked and is only accessible from the water. It is recommended that the parcel be rezoned to R2 - Low Density Residential, consistent with the adjoining zoning.

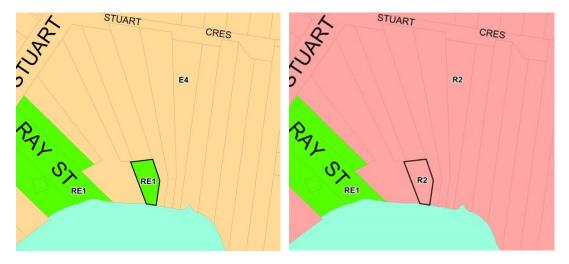
It is also recommended that Council reclassify the land from "community" to "operational" land and consider disposal of the land.



No 1A Stuart Crescent, Blakehurst

#### Possible future land uses

The subject site is proposed to be rezoned to R2 – Low Density Residential. It is an isolated foreshore lot which is only accessible via private property or the water. Council considers that that sites use as community land is restricted due to the lack of access to the community and potentially the site could be sold to the adjoining owner to provide waterfront access.



Existing Zoning KLEP 2012

Proposed Zoning


## Proposed reclassification of Council owned land at No 21A Queens Road, Connells Point (Lot E, DP373733)

No 21A Queens Road, Connells Point was acquired by Council to form a foreshore link to Redin Place Reserve. The continuation of the foreshore link however has now been abandoned and the lot remains as an isolated parcel of open space, only accessible from the water.

The subject site is currently leased to the adjoining land owners at No. 15 and No. 21 Queens Road, as an extension to their private open space and provides these properties with waterfront access. The subject site contains landscaping, steps and two (2) private jetties.

The parcel is landlocked and is only accessible from the water. It is recommended that the parcel be rezoned to  $R_2$  – Low Density Residential, consistent with the adjoining zoning.

It is also recommended that Council reclassify the land from "community" to "operational" land and consider disposal of the land.



No 21A Queens Road, Connells Point

#### Possible future land uses

The subject site is proposed to be rezoned to R2 - Low Density Residential. It is an isolated foreshore lot which is only accessible via private property or the water. Council considers that that sites use as community land is restricted due to the lack of access to the community and potentially the site could be sold to the adjoining owner to provide waterfront access.




Existing Zoning KLEP 2012

Proposed Zoning

## Proposed Reclassification of Council owned land at No. 8A Wyong Street, Oatley (Lot 15, DP 746853)

No. 8A Wyong Street is open space that is situated between two dwellings and adjoins the railway reserve however there is no access from this parcel of land onto the adjoining reserve. The land previously contained playground equipment however this was removed due to its age and lack of use.

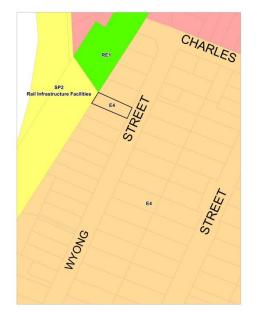
The subject site is currently zoned E4 – Environmental Living and the area has been identified as low usage as open space. Council currently maintains the site (grass mowing) and there is no equipment or furniture situated in the park.

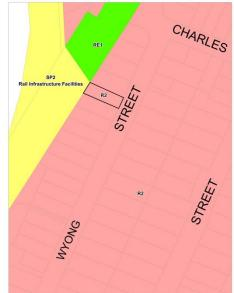


No 8A Wyong Street, Oatley

#### Possible future land uses

The subject site does not provide any community benefit in that it does not provide linkages to other existing open space. It is considered appropriate to convert the zoning to R2 - Low Density Residential and reclassify the parcel from "community" to "operational" land and consider disposal of the land.



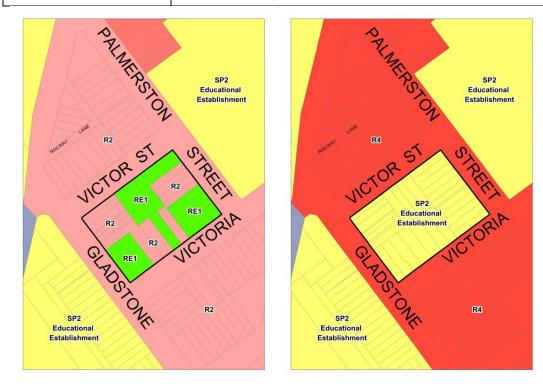


Existing Zoning KLEP 2012

Proposed Zoning

# Appendix 7 – SP2 Infrastructure Zonings

Address	Comments	Recommendation
Block bounded by Palmerston Street, Victor Street, Gladstone Street and Victoria Street, Kogarah	Land is in the ownership of Minister for Education and Training. The site is currently zoned R2 – Low Density Residential and RE1 – Public Recreation. It is proposed that the site be rezoned to reflect its ownership by the Department of Education	That the block bounded by Palmerston Street, Victor Street, Gladstone Street and Victoria Street, Kogarah be rezoned from R2 – Low Density Residential and RE1 – Public Recreation to SP2 – Educational Establishments.



Address	Comments	Recommendation
Nos 30-38 Belgrave Street and Nos 4-10 South Street, Kogarah	Land is in the ownership of Health Administration Corporation (St George Private Hospital).	It is recommended that the sites be rezoned to SP2 – Health Services Facilities
	The subject sites are currently zoned B4 – Mixed Use	



Address	Comments	Recommendation
Nos 70-72 and Nos 80-82 Jubilee Avenue, Nos 91-105 and 109-111 Rocky Point Road and 40-46 & 52 Ercildoune Avenue, Beverley Park	The land is currently in the ownership of Calvary Healthcare and is used as part of Calvary Hospital. Subject sites are currently zoned R2 – Low Density Residential.	That Nos 70-72 and Nos 80-82 Jubilee Avenue, Nos 91- 105 and 109-111 Rocky Point Road and 40-46 & 52 Ercildoune Avenue, Beverley Park be rezoned from R2 – Low Density Residential to SP 2- Health Services Facility

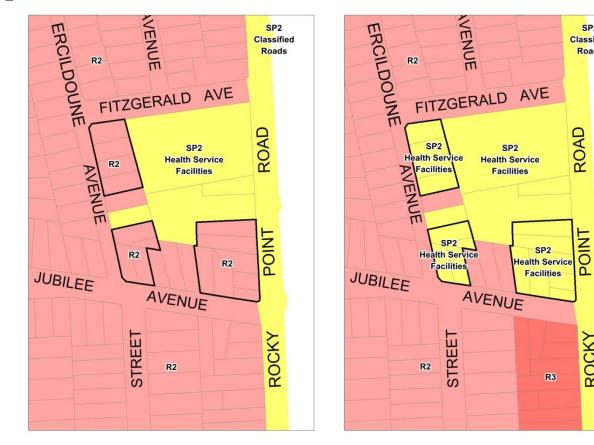
SP2

Classified

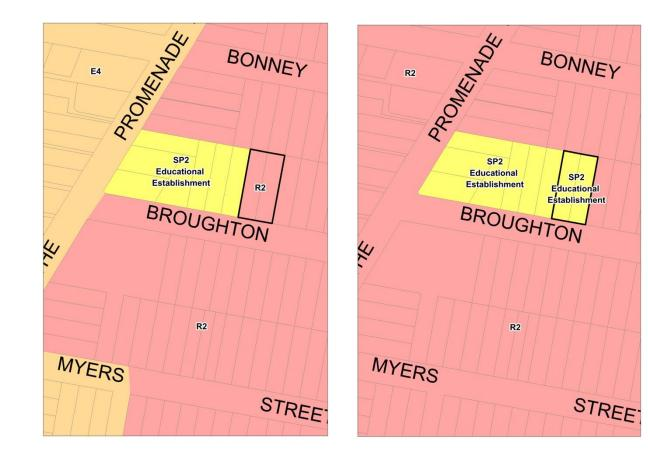
Roads

ROAD

ROCKY



Address	Comments	Recommendation
Nos 17-19 Broughton Street, Sans Souci	Land is in the ownership of Catholic Archdiocese of Sydney and is currently utilised as part of St Finbars, Sans Souci. The subject sites are currently zoned R2 – Low Density Residential	That No 17-19 Broughton Street, Sans Souci be rezoned to SP2 – Educational Establishments.



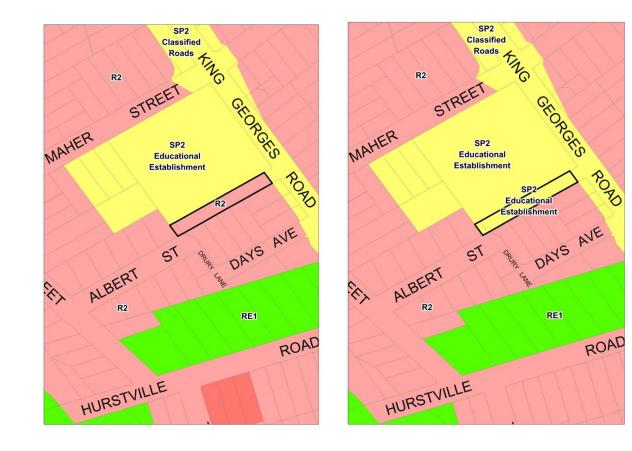
Address	Comments	Recommendation
No 170 Connells Point Road, Connells Point	Land is in the ownership of Department of Education and is currently utilised as part of Connells Point Public school.	That No 170 Connells Point Road, Connells Point be rezoned to SP2 – Educational Establishment.
	The subject site is currently zoned R2 – Low Density Residential	



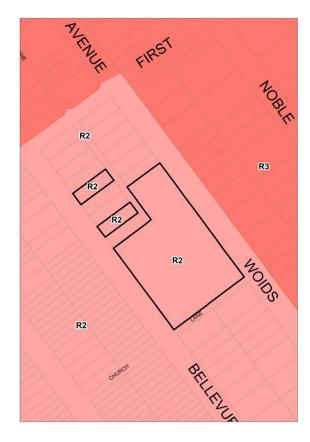
Address	Comments	Recommendation
29A Greenacre Road, South Hurstville	The subject site was previously the South Hurstville Bowling Club but has been recently sold to the Catholic Archdiocese of Sydney. It is currently zoned RE2 – Private Recreation, but is currently not being utilised as a club. It is considered that the long term use of the site will be an educational establishment and as such the zone should reflect the future use.	That No 29A Greenacre Road, South Hurstville be rezoned to SP2 – Educational Establishments.
	It is recommended that the site be rezoned to SP2 – Educational Establishment.	

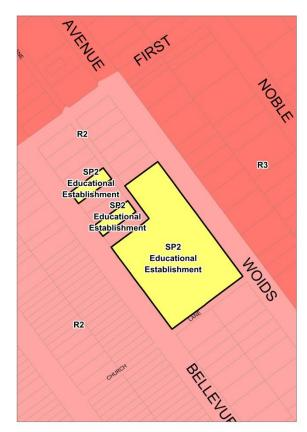


Address	Comments	Recommendation
Lot I, DP122877 & Lot I, DP122875 (known as No 30 Maher Street), Hurstville	The subject sites are currently in the ownership of the Department of Education and it appears that the sites form part of Hurstville Public School. The subject sites are currently zoned R2 – Low Density Residential.	That Lot I, DP122877 & Lot I, DP122875 (known as No 30 Maher Street), Hurstville be rezoned to SP2 – Educational Establishments



Address	Comments	Recommendation
Nos 51-69 Woids Avenue, No 50	The subject sites are currently part of the St George Christian School. The current zoning is R2 – Low Density Residential.	That Nos 51-69 Woids Avenue, No 50 Bellevue Parade and Nos
Bellevue Parade and Nos 56-58 Bellevue Parade, Allawah	It is recommended that the sites be rezoned to reflect the school use on the site	56-58 Bellevue Parade, Allawah be rezoned to SP2 – Educational Establishment.





Address	Comments	Recommendation
Part of No 4 Water Street, Sans Souci	No 4 Water Street currently contains a building adjacent to Water Street, which houses the Water Police and Department of Fisheries. The remainder of the site contains a boat mooring facility and water. The site is non-Council owned land in the ownership of the Crown and is currently zoned RE1 – Public Recreation.	That part 4 Water Street, Sans Souci be rezoned to SP2 – Emergency Services Facilities

